



LEWISHAM'S LOCAL DEVELOPMENT FRAMEWORK

SUSTAINABILITY APPRAISAL SCOPING REPORT

OF

LEWISHAM TOWN CENTRE AREA ACTION PLAN

UPDATED OCTOBER 2010

Produced for Lewisham Borough Council By

based on the original 2005 SA Scoping Report By

FABER MAUNSELL AECOM



Summary

FaberMaunsell's Sustainable Development Group produced a **Sustainability Appraisal Scoping Report for the draft** Lewisham Town Centre Area Action Plan, in 2005. A number of documents and studies set the scene for the preparation of the Area Action Plan. These included the Lewisham UDP, the London Plan, the Lewisham Gateway SPG and the draft Lewisham Town Centre Development Strategy. The Lewisham Town Centre AAP was progressed to Preferred Options stage in 2007 and an accompanying draft Sustainability Appraisal was produced at this stage. However work on the AAP was paused to allow for the progression of the Core Strategy. The Core Strategy has now reached submission stage, and therefore work on the AAP has recommenced. Since 2007, Government guidance on the production of Local Development Documents has moved on, therefore the AAP and accompanying SA are being reviewed and updated in this context. Urban Practitioners have been appointed to **progress** the AAP and **update the** accompanying SA reports.

This Scoping Report has been reviewed and updated to reflect changes in the wider planning policy framework, and in particular to reflect the Sustainability Objectives produced for Lewisham's Core Strategy. The SA Framework for the AAP has been reviewed and updated to complement these objectives, and baseline information has been updated where necessary.

The scoping report includes:

- The Area Action Plan objectives;
- The other plans, programmes and objectives relevant to the plan, with information on synergies or inconsistencies;
- Baseline information, either already collected or still needed, with notes on sources and difficulties encountered;
- Social, environmental, and economic issues identified;
- The proposed Sustainability Appraisal Framework, including the sustainability appraisal objectives and indicators (and targets where these are proposed), and an explanation of how they were chosen;
- Proposals for the structure and level of detail of the SA Report.

Lewisham Town Centre is in a dynamic and strategic location in southeast London. The town centre is especially well connected to central London by rail and DLR and has developed as an important retail and service centre, centred on the historic street market, and the Riverdale Shopping Centre.

The following key area objectives for the plan have been proposed, as follows:

- **Objective 1 Retail and town centre status:** To support and improve the vitality and viability of Lewisham town centre by enhancing distinctive features such as the street market and achieving Metropolitan Centre status by 2026 through the delivery of 40,000 sq.m of additional retail floor space, 4,300 sq.m of additional leisure floorspace and maintaining the existing proportional level of public car parking in comparison to growth in retail floorspace.
- **Objective 2 Housing:** To deliver up to 1,500 additional new homes by 2016 and a further 1,100 additional new homes by 2026 to create a sustainable and mixed



community in line with the Core Strategy with highest densities focused in locations with the highest level of accessibility.

- **Objective 3: Sustainable Design:** To ensure that the development of individual sites and the phasing of delivery results in a co-ordinated and cohesive place and the application of consistently high quality sustainable urban design and construction.
- **Objective 4 Employment:** To maximise job opportunities by retaining/re-providing employment generating uses and the redevelopment of key sites throughout the centre for a range of non-residential uses, including offices.
- Objective 5 Open space/recreation
- To encourage healthy lifestyles through the maintenance, protection and improvement of the supply of publicly accessible open space (including public realm and the town centre streetscape), and incorporate additional recreational and open space as part of new developments.
- **Objective 6 Transport:** To encourage patterns of development which supports walking, cycling and the use of public transport, reduces the need for private car travel, maintains and where possible improves the high levels of public transport accessibility of the town centre and knits the centre in with the surrounding area.
- **Objective 7 Environment:** To protect and enhance the Rivers Quaggy and Ravensbourne, ensure that the town centre adapts to the impact of climate change and mitigates heat island effects and deliver low carbon energy through a range of approaches including a decentralised energy network.
- **Objective 8 Community:** To create a place that enables and promotes the adoption of healthy lifestyles and delivers appropriate levels of educational, community and leisure facilities that keep pace with proposed growth.
- **Objective 9 Implementing and monitoring the AAP:** To ensure that partners in the public, private and third sectors continue to work together to ensure that the forecast growth in the town centre is carefully monitored, managed and delivered throughout the plan period.

Key sustainability issues for Lewisham town centre have been identified from a review of baseline information, published reports, and the feedback from a number of consultation exercises. These issues are included, in Section 7.

Based on the evidence gathered, this scoping report sets out a framework for appraising the Area Action Plan against a set of sustainability objectives. This appraisal will continue through the process of the preparation of successive drafts and will be reported on at two key stages before the Area Action Plan is adopted.

The **sustainability appraisal objectives** have been tailored to reflect local concerns as well as national and regional issues. The sustainability appraisal framework may also serve as the basis for monitoring eventual implementation of the Area Action Plan.

The proposed sustainability appraisal objectives are as follows:

Ref	Торіс	Sustainability Appraisal Objectives
Social		
Soc1		To increase the provision of high quality affordable homes with good connectivity to public transport



Ref	Торіс	Sustainability Appraisal Objectives	
Soc2	Decent homes	To increase the provision of housing that meets decent homes standards	
Soc3	Access to river	To increase recreational access to the Quaggy and Ravensbourne rivers	
Soc4	Community facilities	To increase the provision of accessible and inclusive everyday facilities	
Soc5	Heritage assets	To protect and enhance heritage assets and utilise the historic environment in the creation of sustainable places	
Soc6	Culture	To protect and enhance cultural diversity and promote community cohesion and civic pride	
Soc7	Crime	To reduce crime levels in the town centre and reduce fear of crime	
Soc8	Education	To increase access to lifelong learning	
Soc9	Social inclusion and deprivation	To improve access to amenities for vulnerable members of the community and reduce poverty and deprivation	
Soc10	Road safety	To improve pedestrian safety in the town centre	
Soc11	Health	To improve inclusive access to local healthcare facilities and encourage healthy lifestyles through sustainable urban design	
Soc12	Noise	To reduce noise from road traffic, construction and industry	
Soc13	Open space	To increase the quality and provision of publicly accessible open spaces	
Environ	mental		
Env1	Effects of climate change	To ensure Lewisham town centre is resilient to climate change by using mitigation and adaptation measures through sustainable design and construction	
Env 2	Flood risk	To reduce and manage the risk and effects of flooding	
Env3	Sustainable transport	To reduce dependency on private cars through enhancing pedestrian, cycle and public transport routes throughout the town centre	
Env4	Renewable energy	To increase on-site renewable energy provision	
Env5	Energy efficiency	To increase the energy efficiency performance of existing buildings	
Env6	Waste and recycling	To reduce the consumption of materials and resources and the production of waste and increase the amount of waste recycling	
Env7	Water use	To provide sustainable sources of water and promote water efficiency	
Env8	Air quality	To improve air quality	
Env9	Nature conservation	To value, protect and enhance biodiversity, maintain and enhance sites of nature conservation interest and improve water quality of local waterbodies	



Ref	Торіс	Sustainability Appraisal Objectives		
Env10	Maintain and enhance landscapes and townscapes	To reduce the amount of derelict and/or contaminated land and improve the quality and design of the townscape		
Sustainal	ble economic growth			
Eco1	Retail offer	To increase the diversity of the retail offer		
Eco2	Evening economy	To encourage a vibrant, well-managed evening economy		
Eco 3	Resilient economy	To ensure the town centre is capable of adapting to changes in the economy and environment		
Eco3	Local business	To increase density of local business		
Eco4	Employment opportunities	To increase access to local employment and reduce local unemployment		

Following the publication of this Scoping Report, the Sustainability Appraisal will inform and develop in step with production of the Area Action Plan. The **next steps in the Sustainability Appraisal** process are as follows:

- Consultation on the Scoping Report;
- Consultation on the revised Sustainability Appraisal (coinciding with consultation on the Further Options Report (2010) for the Area Action Plan);
- The Sustainability Appraisal Report;
- Consultation on the Sustainability Appraisal Report (coinciding with consultation on the Area Action Plan);
- Monitoring and Review.



TABLE OF CONTENTS

1. Background	8			
1.1. Lewisham Local Development Framework	8			
1.2. Lewisham Town Centre Area Action Plan	8			
1.3. Sustainability Appraisal				
1.4. Strategic Environmental Assessment				
1.5. The Sustainability Appraisal Process				
1.6. Approach to developing Sustainability Appraisal Framework				
1.7. Purpose of the Scoping Report				
 Next Steps in the Appraisal Consultation on the Scoping Report 				
2. Lewisham Town Centre Context				
2.1. Location				
3. Lewisham Town Centre Area Action Plan Vision	16			
4. Relevant Plans, Programmes and Objectives (Task A1)	19			
5. Baseline Information (Task A2)	23			
5.1. Purpose of Baseline Information	23			
6. Issues From Consultations and Studies	24			
7. Summary of Key Sustainability Issues for the SA (Task A3)	25			
8. Proposed Sustainability Appraisal Framework (Task A4)				
8.1. Introduction				
8.2. Proposed Sustainability Objectives	31			
9. Comparison of DPD objectives against sustainability objectives ((Task A5)36			
10. Proposed Structure and Level of Detail for Sustainability Apprais	al Report39			
10.1. Initial Sustainability Appraisal Report				
10.2. Sustainability Appraisal Methodology				
11. Questions to guide consultation responses	41			
APPENDIX 1: Lewisham Core Strategy Vision and Strategic Objectiv	es42			
APPENDIX 2: Plans, programmes and objectives47				
APPENDIX 3: Sustainability Objectives, targets and monitoring67				
APPENDIX 4: Consultation results79				

1. Background

FaberMaunsell's Sustainable Development Group produced a **Sustainability Appraisal Scoping Report for the draft** <u>Lewisham Town Centre Area Action Plan</u>, in 2005. A number of documents and studies set the scene for the preparation of the Area Action Plan. These included the Lewisham UDP, the London Plan, the Lewisham Gateway SPG and the draft Lewisham Town Centre Development Strategy. The Lewisham Town Centre AAP was progressed to Preferred Options stage in 2007 and an accompanying draft Sustainability Appraisal was produced at this stage. However work on the AAP was paused to allow for the progression of the Core Strategy. The Core Strategy has now reached submission stage, and therefore work on the AAP has recommenced. Since 2007, Government guidance on the production of Local Development Documents has moved on, therefore the AAP and accompanying SA are being reviewed and updated in this context. Urban Practitioners have been appointed to **progress** the AAP and **update the** accompanying SA reports.

This Scoping Report has been reviewed and updated to reflect changes in the wider planning policy framework, and in particular to reflect the Sustainability Objectives produced for Lewisham's Core Strategy. The SA Framework for the AAP has been reviewed and updated to complement these objectives, and baseline information has been updated where necessary.

1.1. Lewisham Local Development Framework

The preparation of a **Sustainability Appraisal for the emerging Lewisham Town Centre Area Action Plan** is part of the process prior to its development and adoption as a Local Development Document as part of Lewisham's Local Development Framework

Local Development Frameworks

Local Development Frameworks (LDFs) were introduced through the 2004 Planning and Compulsory Purchase Act and is a generic term to describe a portfolio of planning documents, prepared by the Council, which collectively will deliver the planning strategy for Lewisham. Area Action Plans, like this one being prepared for Lewisham Town Centre, are Development Plan Documents (DPDs). Development Plan Documents are one of a number of types of Local Development Documents that make up the LDFs. All local authorities must produce a Core Strategy DPD as part of their LDF which sets out the strategic planning direction for the area. Further to this, additional DPDs can be produced to set out policies in more detail. In Lewisham the following documents are being prepared:

- Core Strategy
- Site Allocations
- Development Management Policies
- Area Action Plans for the Lewisham and Catford town centres
- An updated Proposals Map

DPDs are subject to consultation during the preparation period and are required to be examined by an independent planning inspector. All DPDs are subject to SA.

1.2. Lewisham Town Centre Area Action Plan

Lewisham Council are preparing an Area Action Plan for Lewisham Town Centre to ensure the forecast growth for the town centre is managed and delivered. Spatial Objective 2 of the emerging Core Strategy sets out the following vision for the town centre:

Lewisham Town Centre will:

- a. Be designated as a Major town centre, and will be further developed so that by 2026 it achieves Metropolitan status on the London-wide retail hierarchy
- b. Accommodate up to 40,000 sq.m of additional retail floor space and 4,300 sq.m of additional leisure floodspace by 2026
- c. Accommodate up to 1,500 additional new homes by 2016 and a further 1,100 additional new homes by 2026
- d. Contain a Local Employment Location (LEL) at Molesworth Street
- e. Be one of the borough's preferred locations for new office development
- f. Contain a strategic development site, the Lewisham Gateway, which will act as a catalyst for regeneration of the town centre.

The Action Plan is the implementation and delivery plan for the changes that will occur in the town centre during this period. In particular, it will provide a detailed planning and implementation strategy for major opportunity sites within the town centre.

A number of documents and studies set the scene for the preparation of the Lewisham Town Centre Area Action Plan. These include the Lewisham UDP, the emerging Lewisham Core Strategy, the London Plan, the draft replacement London Plan, the Lewisham Gateway SPG and the draft Lewisham Town Centre Development Strategy.

1.3. Sustainability Appraisal

The purpose of an SA is to promote sustainable development through better integration of sustainability considerations into the preparation and adoption of plans.

The Government defines sustainable development as:

- Social progress which meets the needs of everyone;
- Effective protection of the environment;
- Prudent use of natural resources; and
- Maintenance of high and stable levels of economic growth and employment.

The SA of planning documents is intended to achieve the following:

- Form an integral part of all stages of plan preparation;
- Provide a mechanism for ensuring that sustainability objectives are translated into sustainable planning policies and proposals;
- Take a long term view of whether and how the area covered by the plan is expected to develop, taking account of the environmental, social and economic effects of the proposed plan;
- Reflect global, national, regional and local concerns and issues; and
- Provide an audit trail of how the plan has been revised to take into account the findings of the SA.

1.4. Strategic Environmental Assessment

The SA of planning documents must also incorporate (where relevant) the requirements of the European Directive 2001/42/EC on the 'assessment of the effects of certain plans and programmes on the environment', commonly referred to as the Strategic Environmental Assessment (SEA) Directive.

SEA focuses exclusively on environmental issues, whilst the broader SA focuses on social and economic issues in addition to environmental issues. Government guidance on undertaking SAs has been prepared so as to accommodate the requirements of the SEA Directive. Consistent with this approach, the preparation of the SA of the emerging Lewisham Area Action Plan DPD will address the requirements of the SEA Directive.

1.5. The Sustainability Appraisal Process

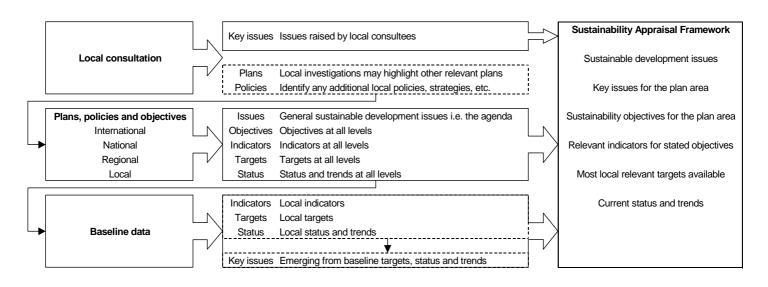
The five key stages of the SA (incorporating SEA) are shown in Figure 1 below.

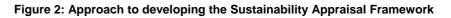
STAGE & OUTPUT	LINKAGES TO PLAN PREPARATION	PURPOSE
<u>STAGE A</u> SCOPING REPORT	Formulated alongside the preparation of the evidence base.	Identify relevant plans and programmes; Establishing the baseline; Setting a framework; Deciding on the scope of the appraisal setting objectives and targets; and Identifying issues.
<u>STAGE B</u> Developing & Refining Options	Formulated alongside the preparation of issues and options.	Refining issues and options for the plan; and Appraise the sustainability of the options.
<u>STAGE C</u> Draft SA Report	Formulated alongside the preparation of the preferred options. Consultation on both will take place at the same time.	Identify preferred options; Assessing the effects of the plan (economic, socia and environmental); and Developing proposals for monitoring the plan.
<u>STAGE D</u> Final SA Report	Formulated alongside the preparation of the submission version. Consultation on both will take place at the same time (Stage D).	Appraising significant changes to the plan arising out of consultation undertaken in Stage C; and The SA to be used as part of determining the 'soundness' of the plan and whether it should be approved or not.
<u>STAGE E</u> Annual Monitoring Report	The sustainability of the Site Allocations DPD will be reviewed as part of the Annual Monitoring Report.	Monitoring implementation of the plan.

Figure 1. Development Plan Document Preparation Process

1.6. Approach to developing the Sustainability Appraisal Framework

Figure 2 summarises the process of developing the proposed Sustainability Appraisal Framework from; the review of existing plans and programmes; the baseline information and the results of consultation. The proposed objectives are based on the Social, Environmental and Economic issues that have been identified.





1.7. Purpose of the Scoping Report

The revised Sustainability Appraisal Scoping Report summarises and reviews the outcomes of the tasks undertaken in the development of the Area Action Plan. Figure 3 is based on tasks A1 - A6 from the Plan Making Manual 2009. These tasks focus mainly on:

- Identifying the key local and wider environmental, social and economic issues relevant to the plan;
- Showing how the issues identified will be used as the basis for a sustainability appraisal framework to compare plan options and support monitoring of the implementation of the plan.

PRE-PRODUCTION

SA stages and tasks

Stage A: Setting the context and objectives, establishing the baseline and deciding on the scope

- Develop and agree appraisal methodology and programme.
- Ensure stakeholder involvement in the appraisal process has been included in the SCI.
- Identify and review other relevant policies, plans and programmes, and sustainable development objectives that will affect or influence the DPD and undertake LDF surveys (A1).
- Collect relevant social, environmental and economic baseline information and produce a characterisation of the DPD area (A2).
- Identify key sustainability issues for the SA to address (A3).
- Develop the SA framework, consisting of the sustainability objectives, indicators and targets (A4).
- Test the DPD objectives against the sustainability objectives and whether the DPD objectives are consistent with one another (A5).
- Produce a Scoping Report and consult relevant authorities, the public and other key stakeholders on the scope of the appraisal and the key issues and possible options for solutions (A6).

Figure 3. Pre-production tasks - first stage of Sustainability Appraisal

1.8. Next Steps in the Appraisal

Following the publication of this revised Scoping Report, the Sustainability Appraisal will inform and develop in step with production of the Area Action Plan as follows:

- Consultation on the revised Scoping Report
- Revised Sustainability Appraisal Report drawn up in conjunction with a Further Options Report AAP
- Consultation on the revised Sustainability Appraisal (coinciding with consultation on Further Options Report for the Area Action Plan)
- Final Submission version of the Sustainability Appraisal Report
- Consultation on the Submission version of the Sustainability Appraisal Report (coinciding with consultation on the Submission version Area Action Plan)
- Monitoring and Review.

1.9. Consultation on the Scoping Report

Planning Policy Statement 1 sets out the principles that the Government believes should underpin community involvement in the planning process. It is clear that Sustainability Appraisal should also involve the public and time is built into the process for consultation at each stage.

The SEA Directive gives rise to specific requirements for consultation with the public and stakeholders. It requires authorities to consult "the public affected or likely to be affected by, or having an interest in" a plan. It also gives rise to the requirement that authorities which, because of their social, environmental and economic responsibilities, are likely to be concerned by the effects

of implementing the plan must be consulted on the scope and level of detail of the information to be included in the SA Report.

In the SEA Regulations the Government has designated three consultation bodies as "authorities with environmental responsibility" (or "consultation bodies"), in relation to the SEA Directive:

- English Heritage,
- Natural England, and
- the Environment Agency.

Additional bodies may be designated as "specific consultation bodies" in the Regional Planning and Local Development Regulations.

The public and the statutory authorities discussed above must be consulted on the plan issues and options – and the sustainability appraisal of these issues and options – at the appropriate time.

As explained in sections 1.3 "Sustainability Appraisal" and 1.4 "Strategic Environmental Assessment", this document is intended to meet both the requirement for a Sustainability Appraisal and the requirements of the SEA Directive.

Consultation on the scoping report in advance of the preparation of the Area Action Plan helps to ensure that all the key local and wider environmental, social and economic issues relevant to the plan have been identified. This will make the sustainability appraisal comprehensive and robust enough to support the Area Action Plan during the later stages of full public consultation and examination.

2. Lewisham Town Centre Context

This section introduces the Lewisham Town Centre area, for which an action plan is being prepared and summarises the strategic and local context.

2.1. Location

The London Borough of Lewisham covers around 13.4 square miles, located in south east London. It is a vibrant and ethnically diverse borough, home to more than 260,000 people.¹

The borough is made up of a collection of diverse neighbourhoods and strong communities ensuring that while the borough and its localities develop, they maintain their unique identities and preserve Lewisham's rich natural and architectural heritage. Adjoined by four other London boroughs², Lewisham occupies a key position on important transport routes (radial and orbital) within London and between central London, Kent and Sussex.

Strategically, the north of the borough forms part of the Thames Gateway, a nationally recognized growth area stretching east to the Kent and Essex coasts along the Thames Estuary³. Lewisham, Catford, New Cross and Deptford are identified as opportunity areas in the London Plan and are expected to be able to accommodate substantial new jobs and or homes.

Lewisham Town Centre is especially well connected to central London by rail and the DLR and benefits from high PTAL of 6b and 6a. It has developed as an important dynamic and strategic retail and service hub and is designated as a Major Centre within the London Plan. Lewisham offers a variety of appeal including the historic street market, comparison goods retail in the Riverdale Shopping Centre and independent specialist retail along the Lee High Road. Employment in the town centre is largely split between Distribution, Hotels and Restaurants (largely retail) providing 30% of total jobs, Banking, Finance and Insurance providing 27% and Public Sector (administration, education and health) accounting for 26%⁴.

The Indices of Multiple Deprivation⁵ show that the area covering Lewisham town centre is among the 20% most deprived areas within England. While educational and health factors demonstrate a mid-table ranking, the indices relating to crime, environment and those affecting children and old people remain in the bottom quintile.

The borough is the 15th most ethnically diverse local authority in England where 130 different languages are spoken. This diversity is apparent in the town centre with the proportion of the overall population from a black and/or minority ethnic origin at 47%.

The town centre has 3 primary schools within and close to its boundary including the current redevelopment of Lewisham Bridge primary school. There are also 2 secondary schools nearby which have benefitted from the Building Schools for the Future (BSF) Programme to rebuild or refurbish every secondary school in the borough within the next decade. Health facilities are provided by 6 GP's and 4 dentists close by and the Lewisham University Hospital located immediately south of the centre providing acute services and a children's centre. In supporting the area Lewisham has a number of community and leisure facilities, while there are also many independent faith group facilities.

¹ According to the Office for National Statistics (ONS) 2007 Mid-Year Population estimate published on 29 September 2009 the population of Lewisham is 261,600

² Greenwich, Southwark, Bromley and Tower Hamlets (across the River Thames)

³ As designated in the Sustainable Communities Plan: Sustainable Communities: Building for the Future 2003

⁴ Annual Business Inquiry, 2008

⁵ Indices of Multiple Deprivation, 2007



. Figure 4: Proposed Area Action Plan boundary

The borough has a wide portfolio of parks and green spaces, whilst within the town centre open space is provided through a mix of green and hard landscaping. Additionally, there is a Site of Importance to Nature Conservation and a number of green corridors that permeate the outskirts of the centre. The River Ravensbourne and the River Quaggy flow north and west respectively through the town centre surrounds converging adjacent to the railway station and continuing north towards the River Thames. The path of both rivers are affected at points by culverts and channeling, while other sections accompany open space (including the Waterlink Way). Large parts of the town centre are at some risk of flooding from these sources although importantly most of the area is protected by flood defences, including the Thames Barrier⁶.

A number of key historical assets exist in Lewisham, including listed and locally listed buildings (some of which are considered to be at risk) and local landmarks as well as the historic street market. The centre also falls within a wider Area of Archaeological Priority.

⁶ Strategic Flood Risk Assessment (SFRA) 2008

3. Lewisham Town Centre Area Action Plan Vision

The Greater London Authority predicts that the overall population of Lewisham is expected to increase by close to a quarter between 2006 and 2031. This represents an additional 64,300 people. The Council, mindful of the above statistic, has a preference for ambitious borough-wide regeneration and growth which could see more than 19,000 new homes in the borough by 2025.

The Council's overarching planning spatial vision is set out in the emerging Core Strategy, the principal document in the LDF. The Core Strategy is underpinned by five thematic strategic objectives:

- Regeneration and growth areas
- Providing new homes
- Growing the local economy
- Environmental management
- Building a sustainable community

The Core Strategy supports the London Thames Gateway growth area and the London Plan Opportunity Area designations, with physical growth and regeneration primarily focused on areas in the north of the borough. This approach responds to the local character of the borough and the need to capitalise on the higher public transport accessibility of the area; intensifying land uses, in town centres and redesignated employment/industrial land.

The Core Strategy sets out the Lewisham town centre as one of the key Regeneration and Growth Areas in the borough. As such, it is expected to accommodate substantial new jobs, homes and supporting facilities and infrastructure becoming a focus of change and significant regeneration.

The Council has undertaken various rounds of public consultation in preparing the Core Strategy and will submit the final version to the Government for its approval in autumn 2010. A decision is expected by early 2011. The Core Strategy Vision and Strategic Objectives are provided as Appendix 1.

The challenge is how the vision for Lewisham town centre as set out in the Core Strategy is implemented through a spatial and land use framework in the form of an AAP.

Lewisham Town Centre AAP Vision

Lewisham Strategic Partnership, of which Lewisham Council is a part, has adopted the following vision for the Borough, as set out in the Sustainable Community Strategy (SCS) 2008-2020 called Shaping our Future:

"Together we will make Lewisham the best place in London to live, work and learn."

The Core Strategy takes forward the SCS vision by setting out a detailed spatial vision for the whole Borough. In terms of Lewisham Town Centre, it sets out the following:

"Lewisham Town Centre will have been transformed into a shopping and leisure destination of exceptional quality, offering a strong focus for community identity and cohesion. The centre will benefit from the Lewisham Gateway site delivering easier and better pedestrian routes between the bus and train stations and the high street, a new road layout and new commercial, retail and residential development. New high quality residential developments will help to increase the number and diversity of people using the centre and support its Metropolitan Town Centre status. The street market will continue to provide an extensive range of goods and its overall contribution to the quality of the urban environment will be improved. The Quaggy and Ravensbourne Rivers will be celebrated by the provision of a network of public green spaces and parks including

Cornmill Gardens. A new landscaped public plaza where these two rivers meet will consolidate the identity of Lewisham as a river valley town and provide an enhanced sense of place and focus. Buildings, streets and spaces will be designed and managed to take account of climate change and incorporate on-site clean and renewable energy technologies, including a decentralised energy network "

This vision has been developed into a series of objectives for the Lewisham Area Action Plan which are set out below. These objectives will guide the production of policy through providing a tool to assess policy and proposals against.

Area Action Plan Objectives

The following objectives have been derived utilising the results of the review of policy, programmes and objectives. The objectives have been organised by theme, to ensure that the AAP covers the full scope of issues and topics defined by statutory documents in the planning framework and contextual strategic documents. The amended objectives will then feed into the Issues/Options phase and the parallel Sustainability Appraisal process.

- Objective 1 Retail and town centre status: To support and improve the vitality and viability of Lewisham town centre by enhancing distinctive features such as the street market and achieving Metropolitan Centre status by 2026 through the delivery of 40,000 sq.m of additional retail floor space, 4,300 sq.m of additional leisure floorspace and maintaining the existing proportional level of public car parking in comparison to growth in retail floorspace.
- Objective 2 Housing: To deliver up to 1,500 additional new homes by 2016 and a further 1,100 additional new homes by 2026 to create a sustainable and mixed community in line with the Core Strategy with highest densities focused in locations with the highest level of accessibility.
- Objective 3: Sustainable Design: To ensure that the development of individual sites and the phasing of delivery results in a co-ordinated and cohesive place and the application of consistently high quality sustainable urban design and construction.
- Objective 4 Employment: To maximise job opportunities by retaining/re-providing employment generating uses and the redevelopment of key sites throughout the centre for a range of non-residential uses, including offices.
- Objective 5 Open space/recreation: To encourage healthy lifestyles through the maintenance, protection and improvement of the supply of publicly accessible open space (including public realm and the town centre streetscape), and incorporate additional recreational and open space as part of new developments.
- Objective 6 Transport: To encourage patterns of development which supports walking, cycling and the use of public transport, reduces the need for private car travel, maintains and where possible improves the high levels of public transport accessibility of the town centre and knits the centre in with the surrounding area.
- Objective 7 Environment: To protect and enhance the Rivers Quaggy and Ravensbourne, ensure that the town centre adapts to the impact of climate change and mitigates heat island effects and deliver low carbon energy through a range of approaches including a decentralised energy network.
- Objective 8 Community: To create a place that enables and promotes the adoption of healthy lifestyles and delivers appropriate levels of educational, community and leisure facilities that keep pace with proposed growth.

• Objective 9 - Implementing and monitoring the AAP: To ensure that partners in the public, private and third sectors continue to work together to ensure that the forecast growth in the town centre is carefully monitored, managed and delivered throughout the plan period.

4. Relevant Plans, Programmes and Objectives (Task A1)

This section summarises plans and programmes and related sustainability objectives established at other levels of the planning system that are relevant to the sustainability appraisal of the Lewisham Town Centre Area Action Plan.

Sustainability Appraisals of Local Development Documents should take account of sustainability policies and objectives set at other levels of the planning system, e.g. in relation to Regional Spatial Strategies and national Planning Policy Statements (or Regional Planning Guidance and Planning Policy Guidance, which they replace respectively). National and international policy and objectives should also be considered where they are relevant.

The table in **Appendix 2** summarises a number of regional and local plans and programmes that have been reviewed with a view to identifying policies, objectives and baseline information of relevance to the Lewisham Town Centre area.

The relevant strategic and local plans and programmes and documents reviewed were:

International			
Agenda 21 Declaration			
Rio de Janeiro (1992)			
Convention on Biological Diversity, Rio de Janeiro (1992)			
Kyoto Protocol to the UN Framework Convention on Climate Change (1997)			
The World Summit on Sustainable Development (WSSD), Johannesburg Declaration on Sustainable Development (Proponent body United Nations) 2002			
Status: Statutory			
European Union			
European spatial declaration on sustainable development, European Union (1999)			
Status: voluntary			
European Spatial Development Perspective (1999)			
EU Sustainable Development Strategy (2001)			
European Community Biodiversity Strategy (1998)			
Sixth Environment Action Programme of the European Community (2002 – 2012)			
Status: voluntary			
Air Quality Framework Directive (96/62/EC) and daughter Directives			
Status: Statutory			
Directive 2003/87/EC			
Landfill Directive 99/31/EC			
Framework Waste Directive (Directive 75/442/EEC, as amended)			
Status: Statutory			
Habitats Directive (Council Directive 92/43/EEC on the Conservation of natural habitats and of wild fauna and flora)			
Status: Statutory			
Birds Directive (Council Directive 79/409/EEC on the conservation of wild birds)			
Status: Statutory			
Water Framework (2000/60/EC)			
Status: Statutory			

EU Sixth Environmental Action Plan (2002)	
National	
Environmental Assessment of Plans & Programmes Regulations (2004)	
Status - Statutory	
Planning and Compulsory Purchase Act (2004)	
Status - Statutory	
Town And Country Planning Act (1990)	
Status - Statutory	
Planning and Energy Act (2008)	
Status - Statutory	
Energy Act (2008)	
Status - Statutory	
Use Classes Amendment Order (2005)	
Status - Statutory	
UK Climate Change Act (2008)	
Planning Policy Statement (PPS) 1: Delivering sustainable development	
PPS: Planning and climate change – supplement to PPS1	
PPG2 Green belts	
PPS3 Housing	
PPS4 Planning for Sustainable Economic Growth	
PPS5 Planning for the historic environment	
PPS9 Biodiversity and geological conservation	
Draft PPS: Planning for a Natural and Healthy Environment	
PPS10 Planning for sustainable waste management	
PPS12 Local spatial planning	
PPG13 Transport	
PPG14 Development on unstable land	
PPG17 Planning for open space sport and recreation	
PPG19 Outdoor advertisement control	
PPS22 Renewable energy	
PPS23 Planning and pollution control	
PPS25 Development and flood risk	
By Design: Urban Design in the planning system (2000)	
Planning and access for disabled people: A good practice guide	
Education and skills – delivering results a strategy to 2006 (revised 2002)	
Sustainable development action plan for education and skills (2003)	
Delivering choosing health: making healthier choice easier (2004)	
CLG employment land reviews: guidance note (December 2004)	
Homes for the future, more affordable, more sustainable (2007)	
Transport 2010: Meeting the local transport challenge (2000)	

UK Air Quality Strategy 'Working together for clean air' Our energy future, creating a low carbon economy (2003) Waste Strategy for England (2008) The Mayor's Air Quality Strategy (2002) and Clearing the air: The Mayor's draft air quality strategy (2010) Developing London's Economy, the Mayor's Economic Development Strategy (2010) Connecting with nature, the Mayor's Biodiversity Action Plan (2002) London Biodiversity Partnership Action Plan (1996) The Mayor's Cultural Strategy (2004) London Climate Change Adaptation Strategy (2008) Streets For All: A Guide to the management of London's Streets - English Heritage (2000) Guide to Preparing Open Space Strategies (2004) Empty Homes in London (2004) London Housing Strategy (2010) The Mayor's Transport Strategy (2010) The London Plan (2008) and the draft London Plan (2010) Mayor of London's Municipal Waste Management Strategy (2003) NHS and Urban Planning in London – Final Report (2003) 'Supplementary Guidance on the protection of strategic views In London The London Road Safety Plan (2001) GLA Supplementary Planning Guidance on Employment Land The Mayor's Ambient Noise Strategy Mayor of London 'Green Light to Clean Power' Energy Strategy (2004) Revised London View Management Framework (2009) London Tree and Woodland Framework Lewisham Lewisham Unitary Development Plan Lewisham Sustainable Community Strategy (SCS) Community Safety Strategy (2008-2011) (SCS)

Safer Lewisham Plan (2009-10)

Lewisham Corporate Plan 2008-2011

Lewisham Volunteering Strategy

Ageing well in Lewisham – A well-being strategy for older people 2007-10

Lewisham Local Cultural Strategy (2002)

Lewisham Regeneration Strategy 2008-20

Lewisham Local Area Agreement (LAA) 2009

Healthier Communities – A health and well-being framework for Lewisham

Lewisham Physical Activity, Sport and Leisure Strategy (2007-12)

Social Inclusion Strategy 2005-13

Local Biodiversity Action Plan - A Natural Renaissance For Lewisham Lewisham Leisure and Open Space Study 2009 Lewisham Housing Strategy 2009 -2014 Brighter futures: Lewisham's Homelessness Prevention Strategy 2009-2014 (DRAFT- June 2009) Lewisham Children and Young People's Plan 2009-2012 Creative Lewisham – Lewisham Cultural and Urban Development Commission Safer Places: The planning system and crime prevention Draft Lewisham Municipal Waste Strategy 2004/05 - 2009/10 Lewisham Carbon Reduction and Climate Change Strategy 2008 Lewisham Local Air Quality Action Plan 2008 Lewisham Strategic Flood Risk Assessment (2008) Lewisham Flood Risk and Development Sequential Test (2009) Lewisham Local Implementation Plan (Transport) Lewisham borough-wide transport assessment (2009) Lewisham Employment Land Study (2008) Health, Well-Being and Care – Lewisham Joint Strategic Needs Assessment (JSNA)(2009) Lewisham Retail Capacity Study (2009) Lewisham Infrastructure Delivery Plan (2009) Lewisham Strategic Housing Market Assessment (2008) South East London Boroughs' Strategic Housing Market Assessment (2009) Lewisham Affordable Housing Viability Assessment (2009) Town Centre Health Checks (2009) Lewisham PPS1 Energy Study (2009) Ravensbourne River Corridor Improvement Plan (2009) South East London Boroughs' Joint Waste Appointment Technical Paper (2009) Lewisham Town Centre Transport Study (2009) Lewisham draft Local Implementation Plan (2010) Lewisham Tall Buildings Study (2009) Lewisham Conservation Area Appraisals and Management Plans Lewisham Children and Young People's Plan (2009) Lewisham Social Inclusion Strategy (2005) Local Education Authority School Plan Lewisham Borough-wide Character Study (2010) Ravensbourne River Corridor Improvement Plan (2010) Lewisham NHS Estate Strategy Healthy Weight, Healthy Lives (PCT with LB Lewisham) 2009

The social, economic and environmental issues that were identified from this review are summarised in Section 7 and included in detail in **Appendix 3**.

5. Baseline Information (Task A2)

This section sets out relevant baseline sustainability information that has been identified and which can inform the selection of objectives, the setting of quantitative targets and later monitoring of plan implementation. Baseline information identified is summarised in Appendix 3.

5.1. Purpose of Baseline Information

The baseline is effectively information which outlines the current and likely future state of the area subject to the Lewisham Town Centre AAP. The purpose of collecting this information and documenting it within this Scoping Report is to:

- Identify sustainability problems;
- Identify possible alternative ways of dealing with sustainability problems; and
- Allow the effects of the Area Action Plan to be adequately predicted (in later stages of the SA process).

5.1.1. Practical Considerations and Limitations

A practical approach is required to both the collection of baseline information and the handling of any gaps now and in the future. In general this scoping report relies on the baseline information listed in **Appendix 2 and 3**, however no fieldwork or any additional surveys were undertaken.

Much of the baseline information available is generic to the region or local authority, rather than specific to Lewisham Town Centre Action Plan Area and surrounding areas. This is not an exceptional situation and in most cases does not affect the usefulness of the information in relation to the sustainability appraisal indicators and objectives.

The social, economic and environmental issues that were identified from this review are summarised in Section 7 and included in detail in **Appendix 3**.

6. Issues From Consultations and Studies

Urban Practitioners consulted on the "Lewisham Town Centre Development Strategy" (August 2004). Consultation was undertaken with key stakeholders through processes such as steering group meetings; the Lewisham Town Centre Walking Audit Event; Lewisham Information Day (Questionnaire); and stakeholder meetings with Councillors, Council Officers, Landowners, the Lewisham Association of Street Traders, the voluntary sector and other key local representatives.

A consultation process was also undertaken for 'Urban Renaissance Lewisham: Health and Social Impact Assessment', March 2004. The stakeholders consulted were defined by the following categories: strategic, service providers, local residents, transient and whole population. A range of approaches was adopted to engage people in the evidence gathering. The methods included: publishing the study through articles in local newsletters, holding workshops for groups such as Primary Care Trust staff, making visits to groups such as tenants and residents associations, devising a school based programme which ran throughout one week, undertaking one-to-one interviews and making questionnaires available where people did not have time to have a discussion or workshop.

Since the preparation of the original scoping report, a series of consultation events have taken place leading up to, and as part of the Issues and Options stage (2005) and the Preferred Options stage (2007). Consultation has included a range of techniques including workshops, exhibitions, written consultation, newsletters, online publications, stakeholder meetings and questionnaires.

The social, economic and environmental issues that were identified from this review are summarised in Section 7 and included in detail in **Appendix 3**.

7. Summary of Key Sustainability Issues for the SA (Task A3)

This section summarises the important sustainability issues for the Lewisham town centre area, with reference to the analysis of:

- Relevant Plans, Programmes and Objectives
- Baseline Information
- Consultation and studies

	Source
•	Lewisham Employment Land Study 2008
•	Shaping our Future Lewisham's Sustainable Community Strategy 2008-20
•	Lewisham Economic Development Business Plan 2004 (Ancer Spa)
•	Lewisham Retail Capacity Study 2009
•	Lewisham Town Centre Health Check Report 2008/09
•	London-wide Town Centre Health Checks Analysis 2008
•	Managing the Night Time Economy 2007
•	Consultation Results

Key issues		Source
Environmental		
Protect and improve biodiversity and natural habitats	•	Shaping our Future Lewisham's Sustainable Community Strategy 2008-20
ncluding local waterways Brownfield sites are important habitat for local species. Species uch as the stag beetle, house sparrow and black redstart are local		Lewisham Leisure and Open Space Study 2009
to this area but numbers have suffered marked declines. The naturalisation of Lewisham's rivers offers the potential to	•	Lewisham (A natural renaissance for Lewisham) Biodiversity Action Plan 2006
reduce flood risk, boost local biodiversity and improve river water	•	Thames Strategy East 2008
quality through biological filtration.	•	Green Chain Policy Document 1977
The Rivers Quaggy and Ravensbourne run through the AAP area and increase the risk of flooding in the area	•	Ravensbourne River Corridor Improvement Plan 2010
Climate change is predicted to increase adverse weather patterns, leading to more intense and severe flooding in flood risk areas.	•	Shaping our Future Lewisham's Sustainable Community Strategy 2008-20
There is a need to reduce flooding and manage risk.	•	Lewisham Strategic Flood Risk Assessment 2008
	•	Sequential Test 2009
	•	Lewisham Characterisation Study 2010
CO_2 emissions contributing to climate change		Shaping our Future Lewisham's Sustainable Community Strategy 2008-20
Climatic change due to greenhouse gas emissions from fossil fuel use are likely to affect the natural environment. The built environment will need to adapt to these changes and find ways of	•	Carbon Reduction and Climate Change Strategy 2008
reducing carbon emissions, including developing viable decentralised renewable energy networks to supply energy to new	•	Lewisham Energy Strategy
and existing developments.	•	Air Quality Action Plan 2008
	•	Lewisham Renewable Energy Study 2009
	•	Strategic Flood Risk Assessment 2008 Sequential Test 2009
	•	Local Implementation (Transport) Plan 2006

Key issues		Source
 Traffic congestion and car dependence A growing population will increase movement, placing pressure on the road network and existing public transport. There is a need to locate development near existing transport links and improve walking and cycling routes and public transport; and adopt a managed and restrained approach to car parking. High levels of air pollution due to traffic Lewisham is exceeding pollution levels for road transport as set out in the Lewisham Air Quality Action Plan. With predicted population growth there is a current and future need to increase the use of sustainable modes of transport and reduce carbon emissions. 	•	Shaping our Future Lewisham's Sustainable Community Strategy 2008- 2020 Local Implementation (Transport) Plan 2006 North Lewisham Links Strategy 2007 Ravensbourne River Corridor Improvement Plan 2010 Borough-wide Transport Study 2010 Lewisham Town Centre Transport Study 2009 Shaping our Future Lewisham's Sustainable Community Strategy 2008-20 Air Quality Action Plan 2008 Health Issues in Planning, Best Practice Guidance 2007 Transport 2025, Transport vision for a growing world city, November 2006
Aging building stock and poor levels of insulation The existing building stock will require updating with improvements in energy efficiency and increases in building Standard Assessment Procedure ratings The need to increase the amount of renewable energy generated in the borough Lewisham's Energy policy requires an increase in the proportion of energy generated from renewable energy sources Low levels of recycling and the need to reduce total waste production There is a need to reduce waste generation and improve recycling and composting rates. With requirements to manage our waste within the borough boundaries this issue will become increasingly important.	•	Lewisham Energy Strategy Lewisham Renewable Energy Study 2009 Shaping our Future Lewisham's Sustainable Community Strategy 2008-20 South East London Boroughs' Joint Waste Apportionment Technical Paper Lewisham Waste Management Strategy

Key issues	Source
Social	
High demand for housing, affordability and continuous growth in population.	 Shaping our Future Lewisham's Sustainable Community Strategy 2008-20
The population is forecasted to rise. The Mayor of London requires 9,750 new residential units to be built in Lewisham by 2017. The	 Lewisham Strategic Housing Market Assessment 2008
average income of the majority of households is insufficient to buy a house.	 South East London Sub Regional Strategic Housing Market Assessment 2009
There is an issue with access to affordable housing in Lewisham, highlighted by Lewisham Housing Commission.	 Housing Strategy 2009
	 Children and Young Peoples Plan
Decent homes	
The percentage of homes that do not meet decent homes standards is reducing, however there is still a need to improve this.	
Improved access to health care, education and community facilities	 Shaping our Future Lewisham's Sustainable Community Strategy 2008-20
Ensure that improved and accessible health, education and	Lewisham Social Inclusion Strategy 2005
community facilities are provided to accommodate the needs arising from new developments and meeting existing needs.	 Lewisham NHS Estate Strategy
	Local Education Authority Plans
Low levels of educational attainment	Lewisham Infrastructure Delivery Plan
There is a need to improve the educational attainment of students in primary and secondary schools as previous years Lewisham has come 132 nd out of 147 authorities in the BVPI results in terms of	 Lewisham Physical Activity, Sport and Leisure Strategy 2006
percentage of pupils achieving A-C in five or more GCSEs.	 Lewisham School Sports Facility Strategy 2006
Addressing deprivation, social exclusion and health inequalities	 Shaping our Future Lewisham's Sustainable Community Strategy 2008-20
Lewisham has a number of severely deprived areas. Fourteen of	 Children and Young Peoples Plan
Lewisham wards have part of their area in the 20% most deprived wards in England. In Lewisham Central residents have also	 Local Education Authority School Plan
reported higher levels of limiting long term illness and lower than average food health levels.	 Lewisham School Sports Facility Strategy 2006
There is a strong link between deprivation levels and health inequality, with residents in deprived areas suffering	 Indices of Multiple Deprivation 2007
disproportionately high levels of health problems.	 Joint Strategic Needs Assessment
General perception of high crime rates in Lewisham	 Shaping our Future Lewisham's Sustainable Community Strategy 2008-20
Though Lewisham has relatively low levels of crime compared to	Lewisham Social Inclusion Strategy 2005
other inner London boroughs, the perception of crime is high. There is a need to provide a safe and well designed urban	Lewisham Local Cultural Strategy 2003
environment with adequate natural surveillance. Lewisham town centre is vulnerable to crime due to the high volume of people	Metropolitan Police statistics
using it, therefore creating a safe environment and improving the perception of crime in the area is essential in achieving the objective to improve the retail performance of the centre.	
Provision of open space and recreational facilities	Shaping our Future Lewisham's
Future growth in the housing sector will result in a lower proportion of open space per 1000 population. Opportunities to provide	Sustainable Community Strategy 2008-20Lewisham Leisure and Open Space Study

Key issues	Source
additional open spaces from potential developments must be used to improve health and well-being. Previous community consultation suggests that access to open and green space is a key issue for local residents.	 2009 Lewisham Physical Activity, Sport and Leisure Strategy 2006 Green Chain Policy Document 1977
Noise	Quality of Life Survey 2004
Road traffic and road works noise are the most problematic types of noise for Lewisham residents, and there are also issues with industrial noise in parts of the borough.	 Best Value performance indicators
Road safety	
The results of stakeholder consultations have identified problems with pedestrian safety, particularly in the High Street, where there are problems with conflict between traffic, buses and pedestrians.	
The number of road accidents although reducing could still be improved.	
Protect and provide opportunities to enhance local heritage assets(cultural, archaeological and historic) from	 Shaping our Future Lewisham's Sustainable Community Strategy 2008-20
redevelopment and recognise the contribution that the historic	 Deptford New Cross Masterplan 2007
environment can make to an area	 Lewisham Local Cultural Strategy 2002
Lewisham has two Grade I listed buildings, a number of Grade II buildings and many locally listed buildings and conservation areas.	 Lewisham Conservation Area Appraisals and Management Plans
The borough has its own architectural identity and character which should be preserved or enhanced, and incorporated into	 Lewisham Local List
development proposals.	 Listed Buildings
	 Lewisham UDP Schedules 1A, 3 and 5
	 Lewisham Leisure and Open Space Study 2009
	 Lewisham Tall Buildings Study 2010
	 Lewisham Characterisation Study 2010

8. Proposed Sustainability Appraisal Framework (Task A4)

This section sets out the framework that will be used to conduct the sustainability appraisal of the Lewisham Town Centre Area Action Plan.

8.1. Introduction

8.1.1. Purpose of the Sustainability Appraisal Framework

The SA Framework provides a way in which sustainability effects can be described, analysed and compared. It is central to the SA process.

8.1.2. Summary of the Appraisal Framework

Overall the framework consists of distinct objectives, for each of which one or more indicators are identified. Ideally each indicator has an associated quantitative target, usually dependent on the availability of appropriate baseline information.

Understanding Sustainability Objectives

The proposed framework is based on a set of sustainability objectives expressed in terms of the desired outcomes. For example, the Sustainability Objective Soc7 is:

To reduce crime levels in the town centre and reduce fear of crime

Understanding Indicators

The sustainability objectives must be amenable to measurement as far as possible. This makes them more useful in comparing options, predicting and assessing impacts, and – in some cases – in eventual monitoring during the implementation of the plan. In other words it should be possible to determine whether an objective has been achieved or not achieved. For this reason one or more measurable indicators have been identified for each objective. It should be possible to judge whether there is predicted (or actual at the plan monitoring stage) progress towards or movement away from achieving objectives based on these indicators alone.

Understanding targets and associated baseline information

Where appropriate targets have been identified, the qualitative objectives have associated targets – preferably quantitative targets – in terms of their respective indicators. While specific targets are very useful – and quantitative targets are ideal – it is generally only possible to identify targets for objectives where relevant baseline information is available.

Baseline information can be any collection of data that documents the current status in relation to an issue and/or the historic situation. This information may be sufficient to establish whether the status of the issue can be described as good or bad and whether the trend is that the situation is getting better or worse. Both quantitative and qualitative baseline information can be of value. For example, it is useful to know both the proportion of people in an area within 500m of a bus stop, and the route of the bus and location of stops relative to desirable destinations. The latter information could be shown on a route map, for example. Some qualitative baseline information has been included in Appendix 3.

8.2. Proposed Sustainability Objectives

The sustainability objectives proposed as the basis for sustainability appraisal of the Lewisham Town Centre Area Action Plan are presented in Table 1 below along with indicators that can be used to monitor achievements against the objectives. These sustainability objectives are distinct from the plan objectives of the Area Action Plan. Further monitoring information, including targets and indicator sources are available in Appendix 3.

Ref	Торіс	Sustainability Appraisal Objectives	Indicators
Social			
Soc1	Affordable homes	good connectivity to public transport	Property prices (£)
			Number of people applying for statutory homelessness
			Number of households in temporary accommodation
			Number of housing completions
			Number of affordable housing completions
Soc2	Decent homes	To increase the provision of housing that meets decent homes standards	Housing completed to Lifetime homes standard
Soc3	Access to river	To increase recreational access to the Quaggy and Ravensbourne rivers	% of residents surveyed expressing satisfaction with the levels of recreational access to the river.
Soc4	Community facilities	facilities	% of residents surveyed satisfied with the community facilities provision
			Delivery of identified social infrastructure
			Funding secured through S106
Soc5	Heritage assets	environment in the creation of sustainable places	Levels of investment in retaining and maintaining listed buildings
			Condition of listed buildings in the local area
			No of buildings on/added/ removed from the English Heritage at risk register
			Up to date conservation area appraisals and management plans for CA's within the AAP area

Ref	Торіс	Sustainability Appraisal Objectives	Indicators
Soc6	Culture	To protect and enhance cultural diversity	No indicator
Soc7	Crime	To reduce crime levels in the town centre	Number of offences per 1000 of population
0007	Chine		Detailed indicators for the following:
			Violence against the person
			Burglaries
			Robberies
			Violent crime
			Sexual offences
Soc8	Education	To increase access to lifelong learning	Adult education provision
			Percentage of pupils achieving 5 or more GCSEs at grades A* -C or equivalent
			Number of learners completing adult basic skills programme
Soc9	Social inclusion and deprivation	To improve access to amenities for vulnerable members of the community and reduce poverty and deprivation	Funding secured through S106
			Gain and losses of community and recreational facilities completed
			Delivery of identified social infrastructure
			Number of visits to libraries
Soc10	Road safety	To improve pedestrian safety in the town centre	Number of road accident casualties per 100,000 population serious or fatal
Soc11	Health	To improve inclusive access to local healthcare facilities and encourage healthy lifestyles through sustainable urban design	Mortality rate from circulatory diseases under age 75
			Mortality rate from all cancers at age 75 or under
			Health life expectancy at age 65

Ref	Торіс	Sustainability Appraisal Objectives	Indicators
Soc12	Noise	To reduce noise from road traffic, construction and industry	Noise complaints
Soc13	Open space	spaces	Number of applications granted or refused on designated open space
			Number of applications within SINCs granted or refused planning permission
			Amount of new open space provided as part of a new development
Environı	mental		
Env1	Effects of climate change	To ensure Lewisham town centre is resilient to climate change using mitigation and adaptation measures through sustainable design and construction	Number of homes achieving Code for Sustainable Homes level 4 or above granted and completed
			Carbon footprint of Lewisham
Env2	Flood risk		Number of permissions granted contrary to the advice of the Environment Agency
			No and size of Living Roofs granted and completed
Env3	Sustainable transport	pedestrian, cycle and public transport routes throughout the town centre	PTAL score of new development
			No. of completed car clubs
			Proportion of journeys made on foot and cycle
			No of new cycle facilities
Env4	Renewable energy	To increase on-site renewable energy provision	No. and capacity of renewable energy granted and completed by type
Env5	Energy efficiency	To increase the energy efficiency performance of existing buildings	NHER, SAP rating for dwellings
			BREEAM, Code for Sustainable Homes for other buildings
			Per capita reductions in CO2
Env6	Waste and recycling	To reduce the consumption of materials and resources and the production of waste and increase the amount of waste recycling	Percentage of water recycled, reused or composted
			Tonnes of waste landfilled per year

Ref	Торіс	Sustainability Appraisal Objectives	Indicators
			Residual household waste per year
Env7	Water use	To provide sustainable sources of water and promote water efficiency	Promote grey water re-use and sustainable water use in new development
Env8	Air quality	To improve air quality	Levels exceeding main air pollutant quality standards
Env9 Env10	Maintain and enhance	To value, protect and enhance biodiversity, maintain and enhance sites of nature conservation interest and improve water quality of local waterbodies To reduce the amount of derelict and/or contaminated land and improve the quality and design of the townscape	Changes in population of selected species Change in biological and chemical river quality Length of river restored/naturalised Net gain amount of Green Infrastructure delivered through new development Changes in biodiversity New and converted buildings on previously developed land No. of schemes including contaminated land remediation granted or completed
			Amount of SINC land
Econom	ic		
Eco1	Retail offer	To increase the diversity of the retail offer	Amount of completed retail floorspace Number of different retail functions and types accommodated in the area
Eco2	Evening economy	To encourage a vibrant, well-managed evening economy	Evening economy – available floorspace Amount of completed leisure and A3 floorspace
Eco3	Resilient economy	To ensure the town centre is capable of adapting to changes in the economy and environment	Percentage of town centre mixed use schemes Proportion of office and retail vacancy rates
Eco4	Local business	To increase density of local business	New business registration rate Percentage of small businesses in an area showing employment growth

Ref	Торіс	Sustainability Appraisal Objectives	Indicators
			Amount of completed office floorspace
			Job density
Eco5	Employment opportunities	To increase access to local employment and reduce local unemployment	Employee jobs in Lewisham town centre % of population of working age who claim unemployment benefit Number of years unemployed by age

9. Comparison of DPD objectives against sustainability objectives (Task A5)

A matrix has been developed in order to compare the objectives for the plan with the sustainability appraisal objectives and find potential or obvious areas of conflict. This matrix is included on the following page.

The results of the comparison show that there are some areas of possible conflict and it is suggested that the following actions are undertaken to resolve the issues:

- Possible conflict with new affordable housing in terms of increasing car use. Add to current SA objectives to include 'with good connectivity to public transport'
- Possible conflict with new retail, residential and business development with increasing open space and protecting biodiversity. Suggest that consideration of biodiversity, open space and reducing impact on environment are included in AAP objectives
- There is possible conflict between provision of additional housing and access to healthcare, employment and other local facilities for existing and new population. AAP objectives would need to provide for this additional demand.
- Possible conflict with new development and heritage value of existing town centre. Suggest that this consideration is included in AAP objectives.

Comparison of DPD objectives against sustainability objectives (Task A5)

	Objective 1 – Retail and town centre status	•	Design	Objective 4 – Employmen t	Objective 5 – Open space/recre ation	Objective 6 – Transport	Objective 7 – Environmen t	community	Objective 9 – Implementin g and monitoring the AAP
Soc1	Positive compatible	Positive compatible	Positive compatible	Possible conflict	Possible conflict	Possible conflict	Positive compatible	Positive compatible	Positive compatible
Soc2	Positive compatible	Positive compatible	Neutral	Neutral	Neutral	Neutral	Positive compatible	Positive compatible	Positive compatible
Soc3	Neutral	Possible conflict	Neutral	Neutral	Positive compatible	Neutral	Positive compatible	Positive compatible	Positive compatible
Soc4	Possible conflict	Possible conflict	Positive compatible	Positive compatible	Neutral	Positive compatible	Positive compatible	Positive compatible	Positive compatible
Soc5	Possible conflict	Possible conflict	Positive compatible	Possible conflict	Neutral	Neutral	Positive compatible	Positive compatible	Positive compatible
Soc6	Possible conflict	Possible conflict	Positive compatible	Positive compatible	Neutral	Positive compatible	Positive compatible	Positive compatible	Positive compatible
Soc7	Positive compatible	Possible conflict	Positive compatible	Positive compatible	Positive compatible	Positive compatible	Positive compatible	Positive compatible	Positive compatible
Soc8	Positive compatible	Neutral	Positive compatible	Positive compatible	Neutral	Positive compatible	Positive compatible	Positive compatible	Positive compatible
Soc9	Positive compatible	Neutral	Positive compatible	Positive compatible	Positive compatible	Positive compatible	Positive compatible	Positive compatible	Positive compatible
Soc10	Positive compatible	Neutral	Positive compatible	Positive compatible	Positive compatible	Positive compatible	Positive compatible	Positive compatible	Positive compatible
Soc11	Neutral	Possible conflict	Positive compatible	Positive compatible	Neutral	Positive compatible	Positive compatible	Positive compatible	Positive compatible
Soc12	Positive compatible	Possible conflict	Positive compatible	Possible conflict	Positive compatible	Positive compatible	Positive compatible	Positive compatible	Positive compatible
Soc13	Positive compatible	Possible conflict	Positive compatible	Neutral	Positive compatible	Positive compatible	Positive compatible	Positive compatible	Positive compatible
Env1	Neutral	Possible conflict	Positive compatible	Possible conflict	Neutral	Neutral	Positive compatible	Neutral	Positive compatible
Env2	Neutral	Possible conflict	Positive compatible	Possible conflict	Positive compatible	Neutral	Positive compatible	Neutral	Positive compatible
Env3	Positive compatible	Positive compatible	Positive compatible	Positive compatible	Positive compatible	Positive compatible	Positive compatible	Positive compatible	Positive compatible
Env4	Positive compatible	Positive compatible	Positive compatible	Positive compatible	Neutral	Neutral	Positive compatible	Neutral	Positive compatible
Env5	Neutral	Neutral	Neutral	Neutral	Neutral	Neutral	Positive compatible	Positive compatible	Positive compatible
Env6	Positive compatible	Positive compatible	Positive compatible	Positive compatible	Neutral	Neutral	Positive compatible	Neutral	Positive compatible
Env7	Positive compatible	Positive compatible	Neutral	Positive compatible	Neutral	Neutral	Positive compatible	Neutral	Positive compatible
Env8	Positive compatible	Possible conflict	Positive compatible	Possible conflict	Positive compatible	Positive compatible	Positive compatible	Neutral	Positive compatible
Env9	Possible conflict	Possible conflict	Neutral	Neutral	Positive compatible	Neutral	Positive compatible	Neutral	Positive compatible
Env10	Positive compatible	Positive compatible	Positive compatible	Positive compatible	Positive compatible	Neutral	Positive compatible	Neutral	Positive compatible
Eco1	Positive compatible	Possible conflict	Positive compatible	Positive compatible	Possible conflict	Neutral	Positive compatible	Positive compatible	Positive compatible

	Objective 1 – Retail and town centre status	Objective 2 - Housing	- ⁻	Objective 4 – Employmen t	– Open	Objective 6	Objective 7 – Environmen t	– Leisure	Objective 9 – Implementin g and monitoring the AAP
Eco2	Positive compatible	Neutral	Positive compatible	Positive compatible	Positive compatible	Positive compatible	Positive compatible	Positive compatible	Positive compatible
Eco3	Positive compatible	Possible conflict	Positive compatible	Positive compatible	Positive compatible	Neutral	Positive compatible	Positive compatible	Positive compatible
Eco4	Positive compatible	Possible conflict	Neutral	Positive compatible	Possible conflict	Neutral	Positive compatible	Positive compatible	Positive compatible
Eco5	Positive compatible	Possible conflict	Neutral	Positive compatible	Neutral	Positive compatible	Positive compatible	Positive compatible	Positive compatible

10. Proposed Structure and Level of Detail for Sustainability Appraisal Report

This section sets out how the Initial Sustainability Appraisal will be carried out and how the associated report will be structured.

10.1. Initial Sustainability Appraisal Report

10.1.1. Report structure

The revised Sustainability Appraisal Report will include the contents of this scoping report – updated as appropriate – plus the additional items shown in bold, as follows:

- A non-technical summary of the Initial Sustainability Appraisal to support public consultation;
- The plan objectives (including any revisions of the plan objectives as a result of the initial SA process);
- The other plans, programmes and objectives relevant to the plan, with information on synergies or inconsistencies;
- Baseline information, either already collected or still needed, with notes on sources and any problems encountered;
- Social, environmental, and economic issues identified as a result of the work undertaken;
- The SA Framework, including the suggested SA objectives and indicators (and targets where these are proposed), and how they were chosen;
- The strategic options considered and how they were identified; Reasons for eliminating any options will be documented;
- Details of when the appraisal was carried out, by whom, and who was consulted;
- Comparison of the social, environmental and economic effects of the options and an explanation of the appraisal methodology;
- How social, environmental and economic issues were considered in choosing the preferred options;
- Proposed mitigation measures; and
- Proposals for the structure and level of detail of the Full SA Report.

10.2. Sustainability Appraisal Methodology

10.2.1. Overall Assessment of the Plan Against Sustainability Objectives

The Sustainability Appraisal will assess overall whether the contribution that the Area Action Plan makes in relation to each of the sustainability objectives is positive, negative, neutral or uncertain. The following symbols will be used:

- $\checkmark \checkmark$ = Significant positive contribution
- \checkmark = Positive contribution
- 0 = Neutral contribution
- x = Negative contribution
- ****** = Significant negative contribution
- ? = Unknown contribution

10.2.2. Assessing and predicting effects

The overall assessment represented by these symbols will ultimately be determined by the judgement of the persons undertaking the appraisal taking into account the available quantitative and qualitative information that has a bearing. However, the judgement will be arrived at by following a repeatable process that will be documented as part of the appraisal process. The process involves:

- 1. Predicting the effects of the area action plan in relation to each of the sustainability objectives by describing the changes that will arise as a result of implementing the plan.
- 2. Determining the significance of the impacts arising from these changes.

Predicting effects

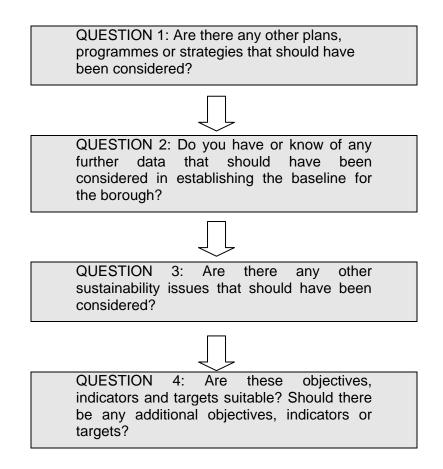
- Predict effects of options in relation to "business as usual" and in relation to each other.
- Describe changes in terms of their
 - o magnitude, their
 - geographical scale, the
 - o time period over which they will occur, whether they are
 - o permanent or temporary,
 - o positive or negative,
 - o probable or improbable,
 - o frequent or rare, and whether or not there are
 - o cumulative and/or
 - o synergistic effects.

Assessing effects

- Determine the significance of an effect e.g. its
 - o scale and permanence and the
 - **nature and sensitivity of the receptor**. It should be noted whether the effect is likely to be
 - o positive, negative, neutral or uncertain, and the
 - o timescale and significance of the effect whether it is likely to be
 - o short-term or long-term, and whether
 - o **major or minor**. Any
 - o cumulative effects should also be identified.

11. Questions to guide consultation responses

Preparation of this document has followed a sequence of tasks which prompted the following questions. The questions are intended to guide your consultation response to this document.



At this stage, the Council is seeking your comments and/or views on the information and proposals that are set out in this document in order to ensure that all aspects of sustainability are considered as part of the appraisal process and in developing the Lewisham Town Centre AAP DPD.

The Council welcomes any general comments, but would particularly value your views on the specific questions raised throughout the document as identified above.

Please forward any comments by 5pm on 6th December 2010 to:

Planning Policy

Planning Service

London Borough of Lewisham

5th Floor Laurence House

1 Catford Rd, Catford

LONDON SE6 4RU

Or

Email planning.policy@lewisham.gov.uk with 'Lewisham TC Scoping Report' as the subject heading

APPENDIX 1: Lewisham Core Strategy Vision and Strategic Objectives

CORE STRATEGY VISION FOR LEWISHAM 2026

In 2026 the regeneration and physical transformation of the London Borough of Lewisham will meet the needs and aspirations of existing and new residents and visitors by creating a sustainable, vibrant, exciting suburb on the edge of inner London one which supports safe, attractive and diverse communities where local people are at the heart of the regeneration process. It will be a place of choice for people to live, work and relax, having played a key part of the success in the Thames Gateway and of London as a world city.

Local, including historic, character will be at the heart of new design. New development throughout the borough will meet the challenges of climate change, flood risk, the need for renewable and low carbon energy, and the use of sustainable materials and construction practices. Accessibility and inclusiveness, and design to reduce crime and the fear of crime will be at the heart of the design of new developments. The provision of new green space will be emphasised both in terms of local recreation and children's play space, and new initiatives for urban food growing and the provision of allotments. Biodiversity in new developments will have been enhanced wherever possible through the provision of on-site open and amenity space, including the use of living roofs and walls. The borough will be greener by a programme of street tree planting.

Key regeneration and development opportunities will have been focused on the localities of Lewisham, Catford, Deptford and New Cross due to the desire to address deprivation issues in order to improve education standards, general health and well-being, and local employment and training, through improvements to the physical and economic environment, facilitated by the availability of sites and informed by character considerations.

Lewisham Town Centre will have been transformed into a shopping and leisure destination of exceptional quality, offering a strong focus for community identity and cohesion. The centre will benefit from the Lewisham Gateway site delivering easier and better pedestrian routes between the bus and train stations and the high street, a new road layout and new commercial, retail and residential development. New high quality residential developments will help to increase the number and diversity of people using the centre and support its Metropolitan Town Centre status. The street market will continue to provide an extensive range of goods and its overall contribution to the quality of the urban environment will be improved. The Quaggy and Ravensbourne Rivers will be celebrated by the provision of a network of public green spaces and parks including Cornmill Gardens. A new landscaped public plaza where these two rivers meet will consolidate the identity of Lewisham as a river valley town and provide an enhanced sense of place and focus.

Deptford and New Cross will become a sustainable location with a high quality environment, where an increasing number of businesses wish to locate, and where people choose to live, supported by new community facilities and public transport. The area will build on its prestigious art and educational institutions (Goldsmiths College University of London, Trinity Laban and the Albany Theatre) to become a thriving centre for creative businesses. Both Deptford High Street and New Cross Road will be vibrant local shopping areas. Deptford High Street will sustain its role in providing a highly varied selection of goods sold by individual traders with a bustling street market at its heart.

Deptford and New Cross will have improved connected street networks, particularly walking and cycling links. Connections to the rest of the borough and London will be easier. The streets, walkways and parks will be of an excellent standard, having taken full advantage of their proximity to the River Thames and local waterways.

The north of the borough will have been transformed by the regeneration of large strategic sites that will provide new places for people to enjoy, and new facilities to support existing and new communities. New development will provide a mix of jobs, training opportunities and high quality homes including housing for families to meet local need, and will have helped to improve residents' quality of life, health and well-being. The physical environment for businesses, and availability of suitable premises will have improved. The local economy will be more diverse and will cater for new and growing sectors including green industries, and service businesses that take advantage of the area's close proximity to central London, and will cater for traditional industrial activities and sites accommodating necessary infrastructure essential to the functioning of London. Millwall Stadium will become an attractive and inclusive leisure destination for all the community. Convoys Wharf will see the re-opening of wharf uses to provide a sustainable facility for the river transport of cargo in association with a new mixed use development providing local jobs and new homes.

Catford Town Centre, home of the council's services and the civic heart of the borough, will be a lively, attractive town centre focused around a high quality network of public spaces. Driven by the redevelopment of key opportunity areas, including the redevelopment of the former Catford Greyhound Stadium site and the Shopping Centre, Catford will have an improved retail offer and will be home to a diverse residential community. The Broadway Theatre and Studio will continue to be a focus for arts and cultural activities and the market will continue to contribute to Catford's identity.

Outside the key areas of physical regeneration, the pleasant character of the many high quality residential neighbourhoods will have been retained by development that is sensitive to context and appropriate in size and scale to its location. The borough will have enhanced its unique assets including the preservation of historic sites and conservation areas; the protection and improvement of parks, gardens and open space and river networks such as the Waterlink Way, South East London Green Chain and the East London Green Grid; improved public transport links; and a network of vibrant major streets connecting and supporting places within and beyond the borough.

Vibrant hubs of local activity, centred on the district and local centres of Blackheath, Downham, Forest Hill, Lee Green, Sydenham, Hither Green and Brockley Cross, will anchor residential areas, deliver essential shops and services needed for daily life and provide enjoyable places for people to meet and use, and will be supported by locally significant business areas. These centres will also be supported by a network of viable local shopping centres and parades such as Crofton Park, Lewisham Way and Grove Park that will provide accessible services and facilities reducing the need to travel.

People living in the Bellingham, Whitefoot and Downham wards will have benefited from the various social and economic programmes addressing and improving health, education, and local employment and training.

Communities across the borough will rely on effective local and excellent facilities to support their day to day life, including the following services: health, education, community, arts, cultural, entertainment, leisure, sports and recreation. All secondary and primary schools will have been rebuilt or refurbished, contributing to improved educational standards. The completion of the East London Line extension (the London Overground) and the Thameslink programme will ensure better connections for the borough to London and beyond.

Lewisham will draw on the resources of all in the community and work together with its partners to deliver the vision to ensure that by 2026 it has capitalised on its many opportunities over the past 15 years.

CORE STRATEGY STRATEGIC OBJECTIVES

Regeneration and growth areas

Core Strategy Objective 1: Physical and socio-economic benefits

Regeneration and redevelopment opportunities in Lewisham, Catford, Deptford and New Cross, through the delivery of new homes and jobs, will be used to secure substantial physical and environmental improvements and socio-economic benefits throughout the area to improve deprivation.

Providing new homes

Core Strategy Objective 2: Housing provision and distribution

Provision will be made for the completion of an additional 18,165 net new dwellings from all sources between 2009/10 and 2025/26 to meet local housing need and accommodate the borough's share of London's housing needs. This aims to exceed the London Plan target for the borough. Of these:

- 2,600 will be distributed within the Lewisham Town Centre
- 1,750 will be distributed within the Catford Town Centre
- 10,625 will be distributed within Deptford and New Cross

• 3,190 will be distributed across the remainder of the borough.

Core Strategy Objective 3: Local housing need

Provision will be made to meet the housing needs of Lewisham's new and existing population, which will include:

- provision of affordable housing
- a mix of dwelling sizes and types, including family housing
- lifetime homes, and specific accommodation to meet the needs of an ageing population and those with special housing needs and
- bringing vacant dwellings back into use.

Growing the local economy

Core Strategy Objective 4: Economic activity and local businesses

Investment in new and existing business and retail development will be facilitated to improve the physical environment for commercial enterprises, to result in a year on year sustainable increase in the size of the borough's economy through:

- protecting and developing a range of employment and training opportunities in the borough
- retaining business and industrial land that contributes to the industrial and commercial functioning of London as a whole, and/or which supports the functioning of the local economy including premises for the creative industries, green industries, business services and other employment growth sectors
- ensuring the future growth of the local economy by the mixed use redevelopment of identified industrial sites that require extensive physical investment and improvement
- developing Lewisham town centre to promote it to a Metropolitan Town Centre by 2026, and maintain the status of Catford as a major town centre, with a focus on quality design and development protecting and enhancing the district shopping centres, local shopping centres, parades and the range of farmers' and street markets, as providers of sustainable local shopping facilities and services to continue to support basic community needs.

Environmental management

Core Strategy Objective 5: Climate change

The Council with its partners will take action to ensure that climate change is adapted to and mitigated against, including those measures necessary to create a lowcarbon borough and reduce carbon emissions by:

promoting resource and water efficiency maximising generation and use of renewable energy and locally distributed energy, particularly for major development sites building to high standards of sustainable design and construction reducing waste generation supporting environmental protection and enhancement including establishing ecological networks minimising the environmental impacts of development including water, noise and air pollution.

Core Strategy Objective 6: Flood risk reduction and water management

The Council with its partners will take action to protect the borough from the risk of flooding and reduce the effects of flooding from all sources, including the Thames, Ravensbourne, Quaggy and Pool rivers, and manage improved water quality by: using the Environment Agency's sequential and exception tests to allocate land for development requiring river restoration and appropriate flood defences as part of development proposals, where appropriate ensuring appropriate local flood defences are maintained and provided for and requiring sustainable urban drainage systems in new development, wherever feasible.

Core Strategy Objective 7: Open spaces and environmental assets

The important environmental, ecological and biodiversity features of Lewisham will be protected and capitalised to promote health and well-being by: protecting all open space including Metropolitan Open Land protecting Sites of Nature Conservation Importance and supporting and promoting local biodiversity requiring green roofs and walls where appropriate implementing the Street Tree Programme improving the quality of, and safeguarding access to, all public open space providing accessible and varied opportunities for health, leisure and recreational activities including the South East London Green Chain Walk, the Green Grid, the Waterlink Way and river and waterways network and the Thames path.

Core Strategy Objective 8: Waste management

Deliver sustainable waste management by implementing the waste hierarchy of prevent, reuse, compost and recycle, and safeguarding sites within the Surrey Canal Strategic Industrial Location to meet Lewisham's waste apportionment of 323,000 tonnes by 2020.

Building a sustainable community

Core Strategy Objective 9: Transport and accessibility

Provision will be made to ensure an accessible, safe, convenient and sustainable transport system for Lewisham that meets people's access needs while reducing the need to travel and reliance on the private car. This will: promote choice and better health facilitate sustainable growth in the key localities for regeneration and growth (Lewisham, Catford, Deptford, New Cross) improve integration, accessibility and connectivity within the borough and the London sub-region.

The Council will ensure that transport and accessibility within the borough: provides for a system of walking and cycling routes and strong links to town centres and public open space, including the Waterlink Way, and promotes the implementation of greenways improves accessibility in the Evelyn, Whitefoot, Bellingham and Downham wards facilitates the movement of freight while minimising the adverse impacts of traffic, noise and emissions delivers key infrastructure projects including the Thameslink programme, the lower 'h' road at Lewisham, removal of the Kender gyratory system and safeguarding provision for the Surrey Canal station as part of the London Overground network.

Core Strategy Objective 10: Protect and enhance Lewisham's character

Lewisham's distinctive local character will be protected through sensitive and appropriate design, in particular those areas requiring managed change and protection such as the borough's heritage assets and their settings, local rivers and landscapes, yet at the same time creating and improving the environment within the key regeneration and growth areas of Lewisham, Catford, Deptford and New Cross. This will mean: ensuring that new development achieves high standards of urban design and residential quality and contributes to a sense of place and local distinctiveness ensuring that new development and alterations to existing buildings are sensitive, appropriate to their context, and make a positive contribution to the urban environment preserving or enhancing the borough's conservation areas, listed buildings and the other identified elements of the historic environment including archaeological remains.

Core Strategy Objective 11: Community well-being

The Council with its partners will provide and support measures and initiatives that promote social inclusion and strengthen the quality of life and well-being for new and existing residents of the borough by: addressing deprivation and health inequalities particularly within the wards of Evelyn, New Cross, Lewisham Central, Whitefoot, Bellingham and Downham creating safer and stronger communities by reducing crime and the fear of crime through innovative design and land use policies providing physical, social and green infrastructure, including high quality health and education facilities, that are accessible and suitable to all of Lewisham's residents, to foster independent community living.

APPENDIX 2: Plans, programmes and objectives

Other relevant plans and programmes	Key objectives and targets relevant to the DPD	Implications for the DPD	Implications for the SA/SEA
INTERNATIONAL			
Agenda 21 Declaration Rio de Janeiro (1992)	Committed countries to the principles of sustainable development. The Convention came into force on 29 December 1993. It has 3 main objectives:	Sustainability principles must underpin the AAP and its policies. This involves the integration and balancing of economic, environmental	SA objectives must ensure sustainability underpins all aspects of the AAP.
Convention on Biological Diversity, Rio de Janeiro (1992)	conserve biological diversity	and social objectives into the AAP.	
	 sustainable use of biological diversity fair and equitable sharing of the benefits of biological diversity. 	Ensure that the protection and enhancement of the borough's biodiversity is accounted for in the AAP.	SA objectives must ensure that biodiversity conservation is adequately factored into AAP policies and other DPDs.
Kyoto Protocol to the UN Framework Convention on Climate Change (1997)	Contains the key obligation requiring the reduction in anthropogenic CO ₂ levels to at least 5% below 1990 levels by 2012.	The AAP must contain policies that address and mitigate the impact of climate change.	Supporting programme.
The World Summit on Sustainable Development (WSSD), Johannesburg Declaration	Adopts a 10-year framework of programmes of action seeking to accelerate the shift towards sustainable consumption and production and reverse the trend in the loss of natural	Reaffirmed UK commitment to sustainable development.	Supporting programme.
on Sustainable Development	resources and biodiversity by 2010.		
(Proponent body United Nations)			
2002			
Status: Statutory			
European spatial declaration on sustainable development	The aim is to work towards a balanced and sustainable development of the territory of the	Reaffirmed UK commitment to sustainable development.	Supporting programme.
Proponent body European Union	European Union.		

1999			
Status: voluntary European Spatial Development	ESDP aims to ensure that the three	AAP should seek to maximise	The SA should include objectives
Perspective (1999)	fundamental goals of European policy are achieved equally in all the regions of EU:	resource sustainability and respect and preserve the existing historical	and criteria related to protecting and enhancing historic and
	 economic and social cohesion conservation and management of natural resources and the cultural heritage more balanced competitiveness of the European territory. 	and cultural landscape of Lewisham as far as possible. The AAP achieves this through the ongoing protection of the borough's conservation areas and policies promoting sustainable design.	cultural heritage and reducing greenhouse gas emissions. The contribution to the form and function of the urban areas of the borough should be viewed positively and the plan's objectives should reflect this.
EU Sustainable Development Strategy (2001)	Proposes measures to deal with important threats to the well-being of people in the EU such as climate change, poverty and emerging health risks.	Sustainability principles must underpin the AAP and all its policies. This involves the integration and balancing of economic, environmental and social objectives into the AAP.	SA objectives should ensure sustainability underpins all aspects of the AAP.
European Community Biodiversity Strategy 1998	Seeks the conservation and sustainable use of biological diversity (ecosystems in their natural surroundings).	The AAP and other DPDs must seek to protect and enhance biodiversity levels in the borough.	The SA objectives should include the protection and enhancement of biodiversity.
Sixth Environment Action Programme of the European Community 2002 - 2012	The programme identifies four environmental areas for priority actions:	The AAP should seek to address these priority areas for action.	Supporting programme.
Status: voluntary	 climate change nature and biodiversity environment and health and quality of life natural resources and waste 		
Air Quality Framework Directive (96/62/EC) and daughter Directives	The Directives aim to reduce specified air pollutants.	AAP requires robust policies relating to improving air quality, which will help to reach attainable targets that	The appraisal framework requires an objective relating to air quality, attainable targets, and recognised
Status: Statutory		are set within the SEA Framework.	indicators that will allow for progress to be effectively monitored.
Directive 2003/87/EC	Introduces an EU wide emissions trading scheme in order to meeting the Community's commitment to achieving an 8% reduction in emissions of greenhouse gases by 2008 to 2012 compared to 1990 levels, and the longer	AAP strategic objectives must focus on reducing the boroughs overall carbon footprint in all planning related areas.	The SA objectives must reflect the carbon reduction targets detailed in the Directive and other national legislation.

	term commitment to reduce global emissions of		
	greenhouse gases by approximately 70% compared to 1990 levels.		
Landfill Directive 99/31/EC	The Directive places limits on the amounts of	The AAP policies should aim to	The SA objectives must aim to
	biodegradable waste sent to landfill sites.	reduce waste generation by	minimise waste generation and
		implementing the waste hierarchy.	maximise sustainable waste
			management in the borough.
Framework Waste Directive (Directive	The Directive seeks to reduce the quantity of	The AAP policies must seek to	The SA objectives must aim to
75/442/EEC, as amended)	waste going to 'final disposal' by 20% from	implement the waste hierarchy in	reduce the amount of waste
	2000 to 2010, and by 50% by 2050, with	order to meet the required target for	requiring final disposal. Indicators
Status: Statutory	special emphasis on cutting hazardous waste.	waste minimisation.	and targets are required for the
			proportion of waste reused/recycled/recovered.
Habitats Directive (Council Directive	Promote the maintenance of biodiversity by	Requirement to include an	Supporting programme.
92/43/EEC on the Conservation of	requiring member states to introduce robust	Appropriate Assessment at preferred	
natural habitats and of wild fauna and	protection measures to maintain or restore	options stage and policies to protect	
flora)	natural habitats and wild species	listed species and habitats included in	
		the Habitats directive.	
Status: Statutory			
Birds Directive (Council Directive	The maintenance of the favourable	The AAP will be required to contain	Supporting programme.
79/409/EEC on the conservation of wild	conservation status of all wild bird species	policies that protect bird species and	
birds)	across their distributional range.	their habitats generally but is obliged	
		to do so with regard to species listed	
Status: Statutory		in the Birds Directive.	
Water Framework (2000/60/EC)	To establish a framework to address pollution	The AAP is required to include	Supporting programme.
	of waterways from urban wastewater and	policies on protection and	
Status: Statutory	agriculture and to improve Europe's waterways		
		reduce urban wastewater discharge into the river systems.	
EU Sixth Environmental Action Plan	The Plan seeks a high level of protection of the		SA objectives must include
(2002)	environment and human health and for general	policies at protecting and enhancing	measures aimed at improving
	improvement in the environment and quality of	the overall environment in the	overall environmental quality.
	life.	borough.	
NATIONAL			
Environmental Assessment of Plans &		Given effect through PPS12 and SA of	The SA structure and content must
Programmes Regulations 2004		Regional Spatial Strategies and LDFs –	reflect that outlined in the
	Transposes the SEA directive into UK law	Consultation Paper	regulations and associated
Status - Statutory			guidance note
Planning and Compulsory Purchase Act	No targets	Clause 38 places a duty on local	The SA structure and content must
2004		authorities to contribute to the	reflect that outlined in the
		achievement of sustainable	regulations and associated

Statua Statutory		development. The local planning	guidanaa nata
Status - Statutory		development. The local planning authority is required to produce a SA to	guidance note
		accompany certain planning	
		documents.	
Town and Country Planning Act 1990	No targets	Set out the procedures for the	Although not directly relevant the
		preparation, approval and adoption of	SA needs to comply with legislative
Status - Statutory		development plans and for the control	requirements.
		of development. Certain parts of the Act	
		need to be adhered to in preparing the	
		LDF.	
Planning and Energy Act 2008	An Act to enable local planning authorities	The AAP can include policies aimed at	The SA objectives should include
	to set requirements for energy use and	increasing the proportion of energy	measures to mitigate against the
Status - Statutory	energy efficiency in local plans.	generated from renewable energy	effects of climate change.
Enorgy Act 2008	Among other energy matters, this Act	sources. The legislation provides an enabling	The SA objectives should include
Energy Act 2008	makes provision for electricity generated	mechanism for the AAP to make	measures to mitigate against the
Statua Statutory	from renewable sources.	provision for decentralised renewable	effects of climate change.
Status - Statutory		energy generation.	
Use Classes Amendment Order 2005	Two new use classes are introduced - A4	The AAP can seek to adopt policies that	The SA objectives should include
	Drinking Establishments and A5 hot food	can control the concentration of these	measures aimed at preserving
Status - Statutory	take aways.	uses in the borough in order to enhance	diversity of retail uses in town
· · · · · · · · · · · · · · · · · · ·		the borough's character.	centres (major, district and local).
UK Climate Change Act (2008)	The net UK carbon account for the year	The Site Allocations DPD should reflect	The sustainability objectives should
	2050 is at least 80% lower than the 1990	objectives for climate change mitigation	consider climate change to ensure
	baseline	and adaptation	that the Site Allocations DPD
			contributes to the target.
UK Strategy for sustainable	Living within environmental limits	These objectives must be considered in	The objectives have been used to
development	Ensuring a strong, healthy and just society	the allocation of sites	develop the sustainability
			objectives.
	Achieving a sustainable economy		
	Promoting good governance		
	Using sound science responsibly		
NATIONAL PLANNING POLICIES			
Planning Policy Statement (PPS) 1:	Sets out the overarching planning principles	The AAP must complement PPS1.	The SA objectives must reflect the
Delivering sustainable development	and policies on the delivery of sustainable	Policies must be worded to enable the	concept of sustainable development
	development through the planning system.	council to adopt more detailed	as outlined in PPS1.
	These policies complement, but do not	implanting strategies to achieve the	
	replace or override, other national planning policies and should be read in conjunction	objectives of PPS1.	
	with other relevant statements of national		

	planning policy.		
PPS: Planning and Climate Change – Supplement to PPS 1 (2007)	Sets out how planning, in providing for the new homes, jobs and infrastructure needed by communities, should help shape places with lower carbon emissions and resilient to the climate change now accepted as inevitable.	The AAP must provide a framework that promotes and encourages renewable and low carbon energy generation. Policies should be designed to promote and not restrict renewable and low-carbon energy and supporting infrastructure.	The SA objectives should include measures to mitigate against the effects of climate change.
Draft PPS: Planning for a Low Carbon Future in a Changing Climate	Sets out a planning framework for securing enduring progress against the UK's targets to cut greenhouse emissions and use more renewable and low carbon energy, and to plan for the climate change.	The AAP should fully support the transition to a low-carbon future in a changing climate.	The SA objective should mitigate and adapt to the impacts of climate change.
PPG2 Green belts	Outlines the manner of designation and safeguarding of green belts to complement the London Plan's objective to safeguard Metropolitan Open Land.	The AAP must be prepared in conformity with the requirements of PPG 2.	The SA objectives must include the protection of open space, green belts and biodiversity.
PPS3 Housing	Sets out the complementary relationship between planning and the need for housing provision	The AAP must detail how and where allocated housing numbers will be accommodated in the borough over the plan period.	The SA objectives must include the provision of sufficient housing of an appropriate standard, mix and tenure.
PPS 4: Planning for Sustainable Economic Growth	Sets out the Government's comprehensive policy framework for planning for sustainable economic development in urban and rural areas.	The AAP must take this PPS into account, and the policies in this PPS are a material consideration which must be taken into account in development management decisions, where relevant.	The SA objectives must encourage sustainable economic growth and development.
PPS 5: Planning for the Historic Environment	The PPS's overarching aim is that historic environment and its heritage assets should be conserved and enjoyed for the quality of life they bring to this and future generations.	The AAP must take this PPS into account, and the policies in this PPS are a material consideration which must be taken into account in development management decisions, where relevant.	The SA objectives must conserve and enhance the historic environment and heritage assets.
PPS9 Biodiversity and geological conservation	Local authorities must take into account the protection of existing biodiversity and geological resources within their jurisdiction in making planning decisions	The AAP should seek to protect and enhance the boroughs local biodiversity and geological features wherever possible.	The SA objectives should include measures to protect and enhance the borough's local biodiversity and geographical resources.
PPS10 Planning for sustainable waste management	Sets out the Government's policies on sustainable waste management and provides guidance on LDF preparation and on determining planning applications.	The AAP must include a policy on sustainable waste management that takes local conditions into account.	The SA objectives must seek to minimise waste generation and increase recycling.
PPS12 Local spatial planning	Sets out the Government's policy on the	The AAP must be prepared in	The SA must comply with the

	preparation of LDFs.	conformity with the requirements of PPS12.	requirements of s19(5) of the
		PP512.	Planning and Compulsory Purchase Act 2004 and should appraise the
			economic, social and environmental
	Integrate land use planning and transport at	The AAD must include policies that	sustainability of the plan.
PPG13 Transport	Integrate land use planning and transport at	The AAP must include policies that	The SA objective must include
	national, regional and local levels in order to	promote sustainable urban design	measures to reduce car dependence
	promote sustainability objectives including	principles that will in turn reduce the	and encourage sustainable forms of
	sustainable transport, accessibility and	need for travel, increase accessibility	transport.
	social inclusion.	and promote the use of sustainable transport.	
PPG14 Development on unstable land	Advice on development of unstable land to	The AAP must take account the	The SA objectives should ensure
	ensure that the physical constraints are	requirements of the PPG 14.	safety levels are considered in site
	accounted for when planning developments.		selection for future development.
PPG17 Planning for open space sport	Criteria for assessing the need for	The AAP should contain policies that	SA objectives must include
and recreation	recreational and leisure facilities and	seek to protect existing open space	measures that protect and maintain
	identifying deficiencies in public open	from inappropriate development.	adequate levels of open space and
	space.		aim to improve the health and well-
			being of the population by promoting
			suitable strategies including those to
			improve the level of accessibility to
			leisure facilities in the borough.
PPG19 Outdoor advertisement control	Aims to ensure that outdoor advertising	The AAP should include policies that	The SA objectives should contain
	contributes positively to the appearance of	promote best practice urban design	measures that seek to enhance the
	an attractive and cared-for environment.	principles that are sensitive to the	borough's streetscape.
		local context.	
PPS22 Renewable energy	The emphasis is on the promotion of	The AAP must be prepared in	The SA objectives must include
	renewable energy via the planning system.	conformity with the requirements of	measures to encourage the use of
		PPS 22.	renewable energy in order to mitigate
			against climate change.
PPS23 Planning and pollution control	Sets out the Government's strategy on	The AAP must be prepared in	The SA objectives should contain
	planning and pollution control, including contaminated land.	conformity with the requirements of PPS23.	measures that seek to minimise pollution.
PPS 25 Development and flood risk	Sets out Government policy on	The AAP must adopt policies that	SA objectives must include
	development and flood risk	manage and mitigate against the risk	measures to minimise and mitigate
		of flooding and adopt a robust	against the risk of flooding.
		approach to avoiding inappropriate	againet the new er needing.
		development in high risk areas.	
Draft PPS: Planning for a Natural and	Sets out the vision for conserving and	The AAP must promote opportunities	The SA objectives must protect open
Healthy Environment	enhancing biological diversity in England	for the incorporation of beneficial	space and conserve natural habitats,
	and includes the broad aim that planning,	biodiversity and geological features	biodiversity and geodiversity, and
	construction, development and regeneration	within the design of development, and	enhance its access routes.
	construction, development and regeneration		

	should have minimal impacts on biodiversity	to maintain networks of natural	
	and geodiversity through the planning	habitats by avoiding their	
Community Infractivity in Louis Ar	system. The Community Infrastructure Levy	fragmentation and isolation.	THE CA people to highlight the second
Community Infrastructure Levy: An overview (2010)	(CIL) is a new charge which local	Infrastructure planning is fundamental to the delivery of the vision for the	THE SA needs to highlight the need for partnership working to improve
	authorities in England and Wales	area, as expressed in the Sustainable	the delivery and provision of
	will be empowered, but not	Community Strategy and AAP.	infrastructure (physical, social and
	required, to levy on most types of	Charging authorities should 5ormally	green) in response to the needs of
	new development in their areas.	implement CIL on the basis of an up-	the local communities.
	The proceeds of the levy will	to-date development plan, and must	
	provide new local and sub-regional	produce a charging schedule settling	
	infrastructure to support the	out the CIL rates in their area. The	
	development of an area in line with	CIL rates should not put at serious	
	local authorities' development	risk the overall development, and use	
	plans.	evidence to strike an appropriate	
		balance between the desirability of	
		funding infrastructure planning	
By Design: Urban Design in the planning	Sets out the Government's aim to	The AAP should include policies	SA objectives must include those
system (2000)	encourage better urban design.	promoting good urban design that is	promoting sustainable urban design
		relevant to the local context.	principles.
Diamaing and access for disabled	The guide size to improve eccessibility		The CA shisetives must include
Planning and access for disabled	The guide aims to improve accessibility	The AAP should include a policy	The SA objectives must include
people: A good practice guide	levels for disabled people by the adoption of	ensuring accessibility for people with disabilities both in the public realm	measures that improve accessibility for all people in the community.
	appropriate urban design strategies.	and proposed developments in order	for all people in the community.
		to maximise the potential for social	
		inclusion.	
Education and skills – delivering results	The Strategy seeks to improve learning and	The AAP should, as part of its	The SA objectives should include a
a strategy to 2006 (revised 2002)	skills for children, young people and adults	emphasis on sustainability, adopt	measure providing for the
	in the community.	planning policies that maximise the	improvement of education and skill
	· · · · · · · · · · · · · · · · · · ·	opportunities for learning in the	levels in the borough.
		borough. Doing so will enhance the	·
		overall quality of life for residents.	
Sustainable development action plan for	The Strategy seeks to improve learning and	The AAP should, as part of its	The SA objectives should include a
education and skills (2003)	skills for children, young people and adults	emphasis on sustainability, adopt	measure providing for the
	in the community in order to create a more	planning policies that maximise the	improvement of education and skill
	sustainable society.	opportunities for learning in the	levels in the borough.
		borough. Doing so will enhance the	
	The everything ships the	overall quality of life for residents.	The CA shipstives should contribut
Delivering choosing health: making	The overarching objective of the	The AAP should contain a policy that	The SA objectives should contain a
healthier choice easier (2004)	Department of Health's PSA is to improve	aims to promote health care in	measure to improve the health and

	the health of the population. The plan recognises the vital importance of co- delivery between local government and the	collaboration with key stakeholder agencies such as the PCT and local hospital trusts.	well-being of the population.
CLG employment land reviews:	NHS in partnership with local communities. The objective of the strategy is to ensure	The AAP, in accordance with a	In accordance with sustainability
guidance note, December 2004	that the best employment sites are protected from incompatible land uses.	suitable evidence base, should adopt a policy on protecting strategically important employment land in order to ensure the ongoing growth of the local economic base.	principles, the SA objectives should seek to integrate the need to protect important employment land with other desirable land uses.
A new deal for transport: better for everyone (1998)	This strategy expresses a commitment to create better, more integrated transport system to tackle the problems of congestion and pollution.	The AAP must adopt a comprehensive sustainable transport policy approach. This would involve urban design policies aimed at reducing the need to travel (promoting mixed use developments), sustainable forms of transport and managing car parking.	The SA objectives should promote a range of measures aimed at promoting sustainable transport to reducing carbon emissions. This can include objectives promoting sustainable urban design to reduce the need to travel and encouraging sustainable modes of travel.
Transport 2010: Meeting the local transport challenge (2000)	The strategy is a long term commitment to increase investment in the transport system in order to improve rates of patronage rates on sustainable modes of travel.	As local authorities have a crucial role in the delivery of this strategy, the AAP must include policies that aim to complement the strategy by adopting 'best practice' urban design principles.	The SA objectives should promote a range of measures aimed at promoting sustainable transport in reducing the boroughs carbon emissions. This can include sustainable urban design to reduce the need to travel and encouraging sustainable modes of travel.
The future of transport White Paper (2004)	 The Strategy is built around three central themes: sustained investment over the long term improvements in transport management. 	The AAP must adopt a comprehensive policy approach aimed at promoting sustainable transport in the borough. This would involve urban design policies aimed at reducing the need to travel (promoting mixed use developments), promoting sustainable forms of transport and managing car parking.	The SA objectives should promote a range of measures aimed at promoting sustainable transport in reducing the boroughs carbon emissions. This can include objectives promoting sustainable urban design to reduce the need to travel and encouraging sustainable modes of travel.
UK Air Quality Strategy 'Working together for clean air' Homes for the future – more	The primary objective of the strategy is that everyone can enjoy a level of ambient air quality in public places which poses no significant risk to health or quality of life. Everyone to have access to a decent home	Local authorities are encouraged to develop their own strategies and advice on air quality.	The SA objectives must include measures that aim to improve ambient air quality in the borough. The sustainability objectives must reflect access to affordable bousing
affordable, more sustainable	at a price which they can afford, in a location where they would like to like and	be based on the principles of Homes	reflect access to affordable housin

	work.	for the Future.	
Our energy, our future, creating a low carbon economy	To replace and update energy infrastructure to address depleting energy resources and climate change.	The use of resources and access to renewable energy should inform the allocation of housing, employment and mixed use development sites.	The use of resources and the potential for renewable energy should be addressed.
Waste Strategy for England	Reduce waste by making products with fewer natural resources	The strategy is particularly relevant to the waste site allocations; these	An objective for waste should be included in the sustainability
	Break the link between economic growth and waste growth	should reflect the objectives of the strategy.	objectives.
	Most products should be used or their materials recycled		
	Energy should be recovered from other wastes where possible		
REGIONAL			
The Mayor's Air Quality Strategy (2002)	The Strategy concentrates on policies to promote healthy living and sets out measures to tackle London's air quality problem.	The AAP should include a policy aimed at improving air quality in line with that in the London Plan and the Council's own Air Quality Management Plan.	The SA objectives should include a measure aimed at improving air quality.
The Mayor's Economic Development Strategy (2001)	The Strategy aims to promote healthy living and help people participate in London's economy.	The AAP should include policies that promote healthy lifestyles in order to allow people to actively engage in London's economic growth.	The SA objectives should include measures that seek to encourage sustainable economic growth.
The Mayor's Biodiversity Action Plan (2002)	This Strategy sets policies and proposals to protect and care for London's biodiversity. Key aims include encouraging the greening of the built environment and the use of open spaces in ecologically sensitive ways.	The AAP should include policies that protect wildlife habitat and recognise opportunities for enhancement of biodiversity in the borough.	The SA objectives should contain measures that seek to protect and enhance biodiversity.
London Biodiversity Partnership Action Plan (1996)	The partnership aims to protect and enhance the capitals habitats and species for future generations to enjoy.	The AAP should include policies that protect wildlife habitat and recognise opportunities for enhancement of biodiversity in the borough.	The SA objectives should contain measures that seek to protect and enhance biodiversity.
The Mayor's Cultural Strategy (2004)	The Strategy sets out the Mayor's proposals for developing and promoting cultural life in London, focusing on four key objectives: excellence, creativity, access and value.	The collective AAP policies should aim to improve the cultural and social aspects of life in the borough.	The collective SA objectives should aim to ensure the enhancement of cultural and social growth in the borough.

London's Warming – The impacts of Climate Change (2002)	The Study aims to identify the threats and opportunities presented by climate change.	The AAP policies should seek to complement the findings of the study.	The SA objectives should be underpinned by the overriding objective of reducing the impacts of
			climate change.
Streets For All: A Guide to the management of London's Streets – English Heritage (2000)	A good practice guide to street scene design, promoting excellence in materials use and workmanship to improve the urban environment and public realm.	The AAP policies on urban design should aim to improve the quality of the borough's public realm and overall streetscape.	The SA objectives should collectively aim to result in an improvement to the borough's streetscape and public realm.
Guide to Preparing Open Space Strategies (2004)	The Guide aims to assist boroughs in producing an open space strategy and establish a common framework for benchmarking and strategic planning in London.	The AAP should adopt policies on protecting open space that are in compliance with the Guide.	SA objectives should include measures to protect and enhance the quality of existing open space.
Empty Homes in London (2004)	The Report highlights the issue of empty homes London. It also sets out the current position with regard to the number of empty homes, summarises recent policy developments and gives information on the activities of the London boroughs, the Empty Homes Agency and the GLA.	The AAP policy on housing should take into account the recommendations of this report.	SA objectives should seek to ensure that sufficient numbers of new dwellings will be provided in the borough in order to accommodate the growth in population.
The Mayor's Transport Strategy (2010)	The MTS details priority areas for transport that directly or indirectly, benefit the environment and the London community.	The AAP policies should aim to complement the transport priorities for action set out in the Strategy.	SA objectives should contain measures that seek to reduce the need for car travel and encourage sustainable modes of transport.
The London Plan (2008)	The London Plan sets out strategic policies for spatial planning and development across London. The overall aim of the London Plan is to ensure London develops in a sustainable manner.	The AAP policies must be consistent with the London Plan as it legally constitutes a DPD.	The SA objectives must be in compliance with the policy objectives contained in the London Plan.
The draft London Plan (2010)	As above, the draft London Plan updates the London Plan to ensure that London develops in a sustainable manner.	The Site Allocations DPD should reflect emerging policy, which represents current thinking.	The sustainability objectives should reflect the Integrated Impact Assessment of the emerging London Plan.
Mayor of London's Municipal Waste Management Strategy (2008)	The overall objective of the strategy is to reduce London's waste generation by 2020 and to sustainably manage the waste that is created. Waste reduction targets are detailed in the strategy.	The AAP should contain a policy on waste management that ensures compliance with the London Plan and also ensures that the objectives of the waste hierarchy.	The SA objectives must include measures that seek to reduce waste production and sustainably manage waste.

NHS and Urban Planning in London – Final Report (2003)	The purpose of the report is to describe how the NHS can engage more effectively in London's urban planning agenda. The report seeks to develop a clear understanding on the likely healthcare demands associated with projected population and housing increases.	The AAP policies must take into account the relationship between healthcare provision and the demands associated with the projected population and housing increases. The infrastructure planning evidence base justifying the AAP should detail the adequacy of healthcare infrastructure and its location, in relation to the projected population and housing growth.	The SA objectives should contain a measure that aims to ensure the ongoing health and well being of the population.	
'Supplementary Guidance on the protection of strategic views In London	The main objective of the guidance in relation to the borough is to protect two strategic views of St Paul's Cathedral that pass through Lewisham.	The AAP policy on urban design must include a measure to ensure that new developments do not compromise strategic views.	The SA objectives must include a measure to maintain and enhance townscapes and streetscapes. This would include the need to protect strategically important views.	
The London Road Safety Plan (2001)	The Plan seeks to reduce traffic congestion and increase safety by use of public transport, walking and cycling. Local boroughs are requested to prepare a Road Safety Plan and take this into consideration when preparing strategic planning documents.	The AAP policies should aim to improve road safety generally by seeking to reduce car use by the promotion of sustainable transport modes and improving the urban design of streets wherever possible.	SA objectives can improve road safety by aiming to reduce car travel and promoting sustainable transport modes.	
GLA Supplementary Planning Guidance on Employment Land	The Guidance details criteria for judging the suitability of land for retention for employment purposes.	The AAP should ensure that suitable amounts of employment land are protected from conflicting land uses.	The SA objectives should include measures that encourage and promote employment and attract new employment opportunities to Lewisham.	
The Mayor's Ambient Noise Strategy	Minimise the adverse impacts of noise on people living and working in, and visiting London using the best available practises and technology.	Protect noise sensitive land uses from noisy development and activities.	The SA objectives should include measures to minimise adverse effects of noise by separating incompatible land uses or mitigating against existing impacts.	
Mayor of London 'Green Light to Clean Power' Energy Strategy	The strategy seeks to minimise the effect of London's energy production by reducing London's contribution to climate change by minimising emissions of carbon dioxide through energy efficiency, combined heat and power, renewable energy and	The AAP should be consistent with London Plan renewable energy targets. Decentralised renewable energy should also be promoted in appropriate developments in order to reduce the borough's carbon footprint.	The SA objectives must include a measure to promote the efficient use of natural resources.	

	hydrogen.		
London Housing Strategy (2010)	Raise aspirations and promote opportunity: by producing more affordable homes, particularly for families, and by increasing opportunities for home ownership through the new First Steps housing programme;	The Site Allocations DPD housing allocations should reflect the principles of the London Housing Strategy.	Sustainability objectives should consider the quality and affordability of housing supply.
	Improve homes and transform neighbourhoods: by improving design quality, by greening homes, by promoting successful, strong and mixed communities and by tackling empty homes;		
	Maximise delivery and optimise value for money: by creating a new architecture for delivery, by developing new investment models and by promoting new delivery mechanisms.		
Revised London View Management Framework 2009	New development should compliment heritage.	Consider the impact of site allocations on strategic views and the historic environment	Sustainability objectives should include the quality of the townscape.
London Tree and Woodland Framework	Plant the right trees in the right places to enhance the environment and quality of life.	Link to AAP and Development Management policies on trees.	Sustainability objectives should relate to landscape features, including trees.
LOCAL			
Lewisham Unitary Development Plan (2004)	The UDP sets out the Council's statutory planning policies on a number of elements including urban design and construction, open space, environmental protection, housing, sustainable transport and parking, employment, town centres and education, leisure and community facilities.	The AAP should enable saved UDP policies to be incorporated into the LDF.	SA objectives should be used to appraise all AAP policies that can lead to saved UDP policies from being included in the LDF.
Lewisham Sustainable Community Strategy (SCS) The SCS sets out the vision for the borough up until 2020 and includes objectives to improve social, environmental and economic outcomes for the borough. The SCS is critically important when formulating the AAP's vision for the borough.		by that of the SCS. The AAP also needs to be in broad conformity with the SCS objectives.	
Community Safety Strategy (2008-	This plan sets out the results of the	The urban design policies in the AAP	The SA objectives should contain

2011) (SCS)	Strategic Assessment which identifies the	should aim to improve community	measures reducing crime and the fear	
Safer Lewisham Plan (2009-10)	key crime and disorder issues that face the borough, and the multi-agency actions that will be deployed to address them.	safety by design. Other policies should seek to improve education, economic growth and employment levels in the borough which will reduce the drivers of crime.	of crime.	
Lewisham Corporate Plan	 The purpose of the Corporate Plan is to: set out the Council's vision, values, strategic direction and key priorities for action up to 2009 and beyond outline the Council's contribution to the delivery of the SCS 	set out the Council's vision, values, strategic direction and key priorities for action up to 2009 and beyond outline the Council's contribution to the		
Lewisham Volunteering Strategy	Increase volunteering and awareness of volunteering in the borough.	The AAP may contain policies that seek to improve levels of social cohesion in the borough.	SA objectives should contain a measure to promote community identity across the borough.	
Ageing well in Lewisham – A well- being strategy for older people 2007- 10The Strategy sets out ten outcomes that must be achieved in order to improve the lives of older people in Lewisham in line with their expectations. It contributes to the delivery of a number of priorities set out in the SCS.		The AAP should contain policies that maximises the quality of life for all residents including the borough's older residents.	The SA objectives should include measures that improve the well being and promote social inclusion of all sectors of the population including older people.	
Lewisham Local Cultural Strategy (2002)	The aim of the strategy is to promote the cultural well being of the area.	The AAP should include a policy that seeks to promote local cultural diversity in the borough	The SA objectives should contain measures that promote the borough's cultural diversity as part of an overall promotion of a sense of community identity and welfare.	
Lewisham Regeneration Strategy 2008-20	The strategy details twelve objectives that relate to three broad themes - people, prosperity and place. The strategy for regeneration also complements the SCS.	The AAP should contain regeneration policies that complement the borough's regeneration strategy and the SCS as part of a coherent strategic policy approach.	The SA objectives should contain objectives that seek to ensure the sustainable development of the borough. This includes measures that seek to promote sustainable regeneration in suitable locations.	
		The AAP should broadly complement the objectives of the SCS.	SA objectives should broadly complement the achievement of the LAA indicators.	

	is a key delivery mechanism of the SCS.			
Healthier Communities – A health and well-being framework for Lewisham	The Strategy aims to complement the achievement of the LAA objectives and seeks to improve the health outcomes for Lewisham residents by adopting preventative measures and other innovative approaches.	The AAP should be in compliance with the objectives of the SCS. As the LAA is the key delivery mechanism for the SCS objectives, it follows that the AAP should also complement meeting the objectives of the strategy.	The SA objectives should contain a measure seeking to enhance the health levels in the borough.	
Lewisham Physical Activity, Sport and Leisure Strategy (2007-12)	 The Strategy provides a framework for activity and development in Lewisham. It has three key aims: increase participation in physical activity and sport enable the Lewisham community to develop its potential in sport develop appropriate infrastructure. 	The AAP should contain policies that seek to promote active lifestyles in the borough by protecting and maintaining open spaces and improving the quality of sports facilities in the borough.	The SA objectives should contain a neasure seeking to enhance the lealth wellbeing levels in the borough.	
Social Inclusion Strategy 2005-13	This strategy centres around five broad themes. It identifies the links between the council's existing strategies and services to enable more joined-up working.	Social sustainability must be a key element in the AAP. Enhancing social inclusion is a key aspect of social sustainability. This requires the promotion of sustainable transport and accessibility for all, implementing good urban design principles and the promotion of health, well being and education for all in the community. Good urban design principles will also enhance social inclusion.	The SA objectives should contain measures to promote social inclusion, measured by the AAP's efforts at improving urban design, transport, education and promoting health and well-being in the borough.	
Local Biodiversity Action Plan – A Natural Renaissance For LewishamThe key objective is the protection and enhancement of areas suitable for wildlife in the borough and to increase citizens' access to nature, even in urban areas.		The AAP should aim to protect and enhance local biodiversity across the borough, including in urban areas and areas that are set for regeneration.		
Lewisham Housing Strategy 2009 - 2014Focuses on delivering the right housing mix to meet the housing needs and aspirations of all the borough's residents and achieving the wider goals expressed within the SCS.		The AAP should be in compliance with the London Plan targets on housing and housing tenure.SA objectives should contain measures providing sufficient of appropriate quality, mix an		
Homelessness Prevention Strategythe Lewisham Housing Strategy. Key2009-2014priorities include:		The AAP should be in compliance with the latest London Plan targets on housing and housing tenure. The London Plan sets a high affordable	SA objectives should contain measures providing sufficient housing of appropriate quality, mix and tenure.	

	 possible and promoting housing options providing long term and sustainable housing protecting and providing support for vulnerable adults and children who are homeless or faced with homelessness promoting opportunities and independence for people in housing need by improving access to childcare, health, education, training and employment reducing Youth Homelessness. 	housing target that should help meet the objectives of the Strategy.	
Lewisham Children and Young People's Plan 2009-2012	The Plan focuses on implementing actions to improving a number of key outcomes for children and young people which will improve their lives and life chances.	The AAP must include policies on education, health and well being, employment, open space and community facilities that will improve the life prospects for the borough's young people.	The SA objectives must include measures that will improve the life outcomes for residents – these can include measures on promotion of education, employment, housing and leisure and community facilities.
Creative Lewisham – Lewisham Cultural and Urban Development Commission	The report details a vision of Lewisham as a visually exciting, creative and imaginative hub, creating a synthesis between urban design, arts, culture and the economy.	The AAP should seek to adopt best practice urban design principles that will maximise sustainability in the borough.	SA objectives as a whole should include measures that will result in a vibrant and dynamic borough.
Safer Places: The planning system and crime prevention	The report offers advice on planning considerations relating to crime prevention. It establishes design principles for all new development which seek to reduce crime and the risk of crime.	The AAP should include a policy promoting best practice urban design principles that among other things aim to design out crime.	The SA objectives should contain measures that seek to reduce crime and other anti-social behaviour.
Draft Lewisham Municipal Waste Strategy 2004/05 – 2009/10	 The objectives of the strategy are to: minimise Lewisham's annual growth in waste to ensure it is less than the national 3% average increase the amount of household waste that is recycled and composted ensure 100% of Lewisham's population is served by recyclable kerbside collection or bring facilities, and to provide sufficient strategically located facilities for bulky household waste. Disposal. 	The AAP should contain policies that promote the waste hierarchy and comply with the London Plan targets on waste minimisation.	The SA objectives should contain a measure that promotes the waste hierarchy and seeks to minimise the generation of waste.
Lewisham Carbon Reduction and	The Strategy is based on achieving a	The AAP should contain polices that	The SA objectives should include

Climate Change Strategy 2008	 lasting and sustained decrease in emissions of CO₂ working with strategic partners and with citizens to: reduce demand for energy increase energy efficiency increase the use of renewable energy tackle fuel poverty 	will reduce the carbon footprint in the borough.	measures that aim to reduce the borough's carbon footprint.	
Lewisham Local Air Quality Action Plan 2008	The key aim is to bring about change to reduce emissions (NO_2 and PM_{10}) from main source of pollution (road transport) in a cost-effective and proportionate way. This is to be achieved by establishing four Area Quality Management Areas (AQMA) with designated geographical boundaries.	The AAP should adopt policies that promote landuses and activities with minimal impacts on air quality.	The SA objectives should include a measure that seeks to improve air quality across the borough.	
School Organisation Plan for the London Borough of Lewisham (2004- 2009)	The plan sets out the Education Authority's vision for education in the borough over the period of the plan. Within this context it sets out a strategy which will guide our approach to the planning of school places.	The AAP should contain a policy that supports the enhancement of schools across the borough under the Building Schools for the Future Programme.Sustainability objectives need consider the adequate provisi school facilities to promote hig standards of achievement.		
COUNCIL STUDIES THAT INFLUENCE	THE AAP			
Lewisham Strategic Flood Risk Assessment (2008)	In accordance with PPS25, the study identifies and provides advice to the Council on the suitability of development in areas at varying risks of flooding across the borough.	The AAP should take the findings of the Flood Risk Assessment into account when developing its preferred spatial plan for the borough.	The SA objectives should contain a measure that seeks to minimise and mitigate the risk of flooding in the borough.	
Lewisham Flood Risk and Development Sequential Test (2009)	In accordance with PPS25, the aim of the sequential test is to identify potential development sites and steer development to areas at lowest risk of flooding. Where there are no reasonable alternative sites in an area of lower flood risk, authorities must ensure that measures are incorporated that render the proposed development's vulnerability to flooding appropriate to the probability of flooding in the area.	The AAP should take the findings of the Flood Risk Assessment into account when developing its preferred spatial plan for the borough.	The SA objectives should contain a measure that seeks to minimise and mitigate the risk of flooding in the borough.	
Lewisham Local Implementation Plan (Transport) (2006)	The Local Implementation Plan (LIP) is a statutory plan to implement the London Mayor's Transport Strategy. The Greater London Authority Act 1999 requires the	The AAP policies on transport should reflect the objectives of the LIP.	The SA objectives should contain a measure that seeks to reduce car travel and increase the use of sustainable transport modes.	

	London borough councils to each prepare a plan (a Local Implementation Plan) to implement the Strategy within their area.			
Lewisham Borough-wide Transport Assessment (2009)	The objective is to produce an integrated multi-modal strategy to support the two preferred spatial growth options.	The transport policies in the AAP should take the recommendations of the transport assessment into account.	The SA objectives should include a measure that seeks to reduce car travel and improve the use of sustainable modes of transport.	
Deptford and New Cross Transport Infrastructure Study (2008)	The study builds on a masterplan prepared for the area. It provides an understanding of the likely travel impacts of new development in the study area and gives commentary on the justification for new investment and a general approach to travel strategies.	The AAP should take the recommendations of this transport infrastructure study into account.	The SA objectives should promote the use of sustainable transport modes in new developments.	
Lewisham Town Centre Transport Study (2009)	The study provides an understanding of the likely travel impacts of new development in the Lewisham Town Centre and gives commentary on the justification for new investment and a general approach to travel strategies.	The AAP should take the recommendations of this transport infrastructure study into account.	The SA objectives should promote the use of sustainable transport modes in new developments.	
Lewisham Employment Land Study (2008)	This study assesses the future demand for employment land, compares it with the land supply under current planning policies and in light of the council's preferred spatial options makes policy recommendations on how far existing employment sites should be safeguarded from redevelopment for other uses.	This study forms part of the evidence base for the AAP. The findings of the study must support the adopted AAP policies.	The SA objectives should include a measure that encourages and promotes the development of employment opportunities in the borough over the long term.	
Health, Well-Being and Care – Lewisham Joint Strategic Needs Assessment (JSNA)(2009)	The report is the result of a joint collaboration between the Council and Lewisham Primary Care Trust (PCT). The JSNA identifies key themes for action aimed at improving long term health in the borough. This will allow the LSP and its individual partners to identify existing and future health needs of the borough and will influence the long term commissioning priorities of health infrastructure providers in the borough.	The JSNA will inform the development of the AAP spatial development policies.	The SA objectives should include a measure that seeks to improve the health and dwell-being of the borough's residents.	

Lewisham Leisure and Open Space Study (2009)	 This strategy aims to provide: a PPG 17 compliant review a borough playing pitch strategy An implementation and prioritised investment plan for the Playing Pitch Strategy. 	 The AAP should include policies on open space to ensure: adequacy and quality of Open space (distribution) protection of open space and biodiversity from development and enhancement where possible Hierarchy of open spaces (MOL, POS, UGS). 	The SA objectives should include measures to protect and maintain open spaces and biodiversity across the borough.
Lewisham Retail Capacity Study (2009)	The Study assesses the existing and future supply and the capacity for additional retail floorspace within the borough and the role played by each of the nine Major and District Town Centres.	This study forms part of the evidence base for the AAP. The findings of the study must support the adopted AAP policies as they relate to retail and town centres.	The SA objectives should include a measure that seeks to attract new investment and maximise sustainable economic growth in the borough.
Lewisham Strategic Housing Market Assessment (2008) and the South East London Sub-regional SHMA (2009)	The SHMA assesses housing provision and need within the borough and the five south east London boroughs. It outlines recommendations for the level of affordable housing and tenure mix, and identifies areas as well as specific groups within the borough and sub-region who may have different housing requirements.	This study forms part of the evidence base for the AAP. The findings of the study must support the adopted AAP policies as they relate to housing provision, mix and affordability.	The SA objectives should include a measure that seeks to facilitate housing provision, including its mix and tenure, and to ensure decent homes for all.
Lewisham Infrastructure Delivery Plan (IDP) (2010)	The IDP provides details of current and future provision of a range of social, physical and green infrastructure, arising from population growth both natural and from potential new development.	This study forms part of the evidence base for the AAP. The findings of the study must support the adopted AAP policies as they relate to the provision of infrastructure.	The SA objectives should include a measure that seeks to provide a range of physical, social and green infrastructure and ensure these facilities/services are accessible.
South East London Boroughs' Waste Apportionment Paper (2010)	The waste paper shows how the South East London boroughs' will manage their waste apportionment as shown in The London Plan.	This study forms part of the evidence base for the AAP. The findings of the study must support the adopted AAP policies as they relate to the management of waste and the allocation of suitable waste sites within the borough.	The SA objectives should include a measure that seeks to minimise the production of waste and ensue its effective management.
Lewisham Tall Buildings Study (2010)	The study identifies those areas of the borough where tall buildings may be acceptable	This study forms part of the evidence base for the AAP. The findings of the study must support the adopted AAP policies as they relate to the location and design of tall buildings.	The SA objectives should include a measure to ensure building design impacts positively on the environment including historic assets.

Ravensbourne River Corridor Improvement Plan (2010)	The improvement plan provides an analysis of the river's character and shows how development and recreation uses along its route can protect and enhance its key characteristics.	This study forms part of the evidence base for the AAP. The findings of the study must support the adopted AAP policies as they relate to the protection and enhancement of the Ravensbourne River Corridor and the activities along its length.	The SA objectives should include measures to ensure the protection and enhancement of open space, biodiversity conservation, promotion of walking and cycling, management of flood risk and appropriate mitigation, enhancement of townscapes and landscape, provision of opportunities to enhance health and well-being and access to leisure services.
--	---	--	--

APPENDIX 3: Sustainability Objectives, targets and monitoring

Appendix 3: Sustainability Appraisal Objectives targets and monitoring

The following table sets out the objectives corresponding indicators, targets and sources and monitoring. Results, trends and targets are included where available.

Ref	Торіс	Objectives	Indicators	Results	Trend comparators	Borough wide targets	Source & monitoring
Social							
Soc1		Property prices (£)	Lewisham 2010 findaproperty.com Flats/ Maisonettes £169,917 Terraced £226,461 Semi-Detached £313,429 Detached £448,946	London 2010 (South East in brackets) Flats/Maisonettes £356,752 (£163,198) Terraced £482,520 (£204,975) Semi-Detached £545,439 (£247,868) Detached		Annual monitoring report Homelessness strategy	
			Number of people applying for statutory homelessness Number of households in temporary accommodation		£867,820 (£430,551)		-
			Number of housing completions	2008/09: 956 2009/10: 867	2001/02: 470 2002/03: 722 2003/04: 778 2004/05: 503 2005/06: 967 2006/07: 347 2007/08: 978	975 housing completions annually	

Ref	Торіс	Objectives	Indicators	Results	Trend comparators	Borough wide targets	Source & monitoring
			Number of affordable housing completions	2008/09: 376 2009/10: 169	2005/06: 246 2006/07: 269 2007/08: 273 & 91 habitable rooms (off site)	429 affordable housing completions annually	
Soc 2	Decent homes	To increase the provision of housing that meets decent homes standards	Lifetime homes standard	2008/09: Lifetime Home standard: 157 dwellings granted	2007/08: Lifetime Home Standard: 1,182 dwellings granted	All homes built to Lifetime Homes targets	Annual monitoring report
Soc3	Access to river	to the Quaggy and	% of residents surveyed expressing satisfaction with the levels of recreational access to the river.				A natural renaissance for Lewisham , Lewisham Biodiversity Action Plan
Soc4	facilities provision of accessible	To increase the provision of accessible and inclusive everyday	% of residents surveyed satisfied with the community facilities provision				Annual monitoring report
		facilities	Delivery of identified social infrastructure				
			Funding secured through S106			Maximise contributions	
Soc5		enhance heritage assets and utilise the historic	Levels of investment in retaining and maintaining listed buildings			Annual review of whether additional heritage assets should be listed	Annual monitoring report
		environment in the creation of sustainable places	Condition of listed buildings in the local area				
			No of buildings on/added/ removed from the English Heritage at risk register				
			Up to date conservation area appraisals and management plans for CA's within the AAP area				

Ref	Торіс	Objectives	Indicators	Results	Trend comparators	Borough wide targets	Source & monitoring
Soc6	Culture	To protect and enhance cultural diversity					Lewisham Local Cultural Strategy
		arvereny					Creative Lewisham - Lewisham Cultural and Urban Development Commission
Soc7	Crime	To reduce crime levels in the town centre	Violent crimes per 1,000 population	2007/08: 41.1	2005/06: 34.3 2006/07: 44.9 Best Quartile 2006/07 England: 13.1 London: 21.95	2006/07: 41.8 2007/08: 22.9	ONS/ Metropolitan Police Service
Soc8	Education	To increase access to lifelong learning	People aged 16-74 with no qualifications	2008: 16,800 (9.5%) London: 12.0% GB:12.4%	2007 Lewisham: 17,000 (9.7%) London: 12.8% GB: 13.1%	Year on year decrease	NOMIS Official Labour Market Statistics Census KS13
			Percentage of pupils achieving 5 or more GCSEs at grades A* -C or equivalent		2005/06: 49% 2006/07: 54.8% 2006/07 England: 61.8% London: 63.23%	Year on year increase	NI
			Number of learners completing adult basic skills programme	2005/06: 1,600	2003/04: 1,480 2004/05: 1,550	2009/10: 1,700	NI
Soc9	Social inclusion	To improve access to amenities for vulnerable members of the community.	Funding secured through S106			Maximise contributions	Annual monitoring report
			Gain and losses of community and recreational facilities completed	y		No net loss	

Ref	Торіс	Objectives	Indicators	Results	Trend comparators	Borough wide targets	Source & monitoring
			Delivery of identified social infrastructure			Delivery in accordance with IDP	
			Number of visits to libraries	2005/06: 6,222	2004/05: 6,018	2009/10: 7,780	LAA, NI 9
Soc10	Road safety	pedestrian safety in	Number of road accident casualties per 100,000 population serious or fatal				BVPI London Borough of Lewisham
Soc11	Health		Mortality rate from circulatory diseases under age 75	102.94		2010/11: 70	LAA, NI 121
			Mortality rate from all cancers at age 75 or under	124.25		2010/11: 107	LAA, NI 122
			65	2001 11.2 (M) 13.5 (F)		2010/11: 13.8 (m) 15.8 (f)	LAA, NI 137, NHS Lewisham
Soc12	Noise	To reduce noise from road traffic, construction and industry	•	2001/02: 8,147 noise complaints	2000/01: 7006	Reduction in noise complaints	LB Lewisham
Soc13	Open space	quality and provision	Number of applications granted or refused on designated open space	2008-09: 0	2007-08: 0	Minimise loss of open space and maximise gains	Annual monitoring report

Ref	Торіс	Objectives	Indicators	Results	Trend comparators	Borough wide targets	Source & monitoring
			Number of applications within SINCs granted or refused planning permission	2008-09: 0	2007-08: 0		
			Amount of new open space provided as part of a new development	This is a new indicator and data will be collected from 2010/11			
Enviro	nmental						
Env 1	Effects of climate change	To ensure Lewisham town centre is resilient to climate change using mitigation and adaptation	Number of homes achieving Code for Sustainable Homes level 4 or above granted and completed	This is a new indi collected from the		All housing built to CSH Level 4	Annual Monitoring report
			Carbon footprint of Lewisham	11.84 tonnes	Lewisham ranked 20 th out of 33 London Boroughs		Environment Agency and Stockholm Environment Institute
Env2	Flood Risk		Number of permissions granted contrary to the advice of the Environment Agency	2008/09: 0	2005/06: 0 2006/07: 0 2007/08: 0	0	Annual Monitoring report
			No and size of Living Roofs granted and completed	2008-09 Granted: 6 Completed: no data		Increase in the number of completed living walls and roofs	
Env3	Sustainable transport		PTAL score of new development	High PTAL for Catford, Lewisham and parts of Deptford		Higher density development to be located within areas with a higher PTAL	TfL
				2009/10: 8 section 106 agreements secured the provision of a 'car club'	This is a new indicator	Year on year increase	Annual Monitoring Report

Ref	Торіс	Objectives	Indicators	Results	Trend comparators	Borough wide targets	Source & monitoring
			Proportion of journeys made on foot and cycle	2001: 2% (home to work trips)		To increase existing walking and cycle trips by 10% in 2012	Annual Monitoring Report
			No of new cycle facilities	This is a new ind collected from 20	icator and data will be 10/11	All permitted development to include cycle facilities	Annual Monitoring Report
Env4	Renewable energy	To increase on-site renewable energy provision	No. and capacity of renewable energy granted and completed by type	2008/09 Completed: 4 Granted: 17 Photovoltaic Panel: 3 Solar: 11 Wind turbine: 3 Biomass boiler: 3 Other sustainable design measures:13	2007/08: No. of permission: 19 Photovoltaic Panel: 3 Solar: 11 Wind turbine: 3 Biomass boiler: 3 Other sustainable design measures: 13 Other renewable energy measures: 9	Maximise renewable energy by type	Annual Monitoring Report Core E3
Env5	Energy efficiency	To increase the energy efficiency performance of existing buildings	BREEAM, Code for Sustainable Homes for other buildings	BREEAM 2008-09 Excellent Standard: 1 CSH – new indicator		BREEAM Excellent	Annual Monitoring report
			Per capita reductions in CO2	2008/09: 0	2005/06: 0 2006/07: 0 2007/08: 0	2011: 4,575 tonnes	LAA, NI 186 Defra LB Lewisham
Env6	Waste and recycling	To increase the amount of waste recycling	Percentage of waste recycled reused or composted	,2009/10: 16.8%	2008/09: 20.55%	25% waste recycled by 2012	Strategic Waste and Management, LBL

Ref	Торіс	Objectives	Indicators	Results	Trend comparators	Borough wide targets	Source & monitoring
			Percentage of municipal waste sent to landfill	2009/10: 10.9%	2008/09: 3.72% 2007/08: 4.84% 2006/07: 9.47% 2005/06: 10.04% 2004/05: 10.46% 2003/04: 11.79%	Year on year reduction	Strategic Waste and Management, LBL
			Residual household waste pe year	r2009/10: 777kg	2008/09: 767.75kg	2009/10: 754kg 2010/11: 716kg	LAA, NI 191 Strategic Waste and Management LBL
Env7	Water use	To provide sustainable sources of water	Promote grey water re-use and sustainable water use in new development				Annual monitoring report
Env8	Air quality	To improve air quality	Levels Exceeding Main Air Pollutant Quality Standards Level of NO2 and PM10			As per AQMA standards	Annual monitoring report London Air Quality archive
Env9	Nature conservation	To value, protect and enhance biodiversity, maintain and enhance sites of nature conservation	Changes in population of selected species			Biodiversity Plan targets	Annual monitoring report
		interest and improve water quality of local waterbodies	Change in biological and chemical river quality	A and B (Good or better) Thames Region: 2008: 3.8%		No decrease in quality	
			Length of river restored/naturalised	2008: 200m Ladywell Fields		Length restored	
			Net gain amount of Green Infrastructure delivered through new development			Year on year growth	-
			Changes in biodiversity	2008/09 No Change	2007/08 Lowland beech and yew woodland: 0.00 ha Wet Woodland: 0.09 ha Lowland mixed deciduous	Maintain and enhance the current population of biodiversity importance	

Ref	Торіс	Objectives	Indicators	Results	Trend comparators	Borough wide targets	Source & monitoring
Env10	Maintain and enhance townscapes and landscapes	and/or contaminated land and improve the quality and design of the townscape		2008/09: 99%		To exceed 90% of dwellings provided on previously developed land No decrease in SINC land	Annual Monitoring Report
Econo							
Eco1	Retail offer	diversity of the retail offer	floorspace	Gross		40,000 sq. m by 2026	Annual Monitoring report

Ref	Торіс	Objectives	Indicators	Results	Trend comparators	Borough wide targets	Source & monitoring
			functions and types accommodated in the area	A2: 269 m2 A3: 716 m2 A4: 0 m2 A5: 243 m2 D2: 803 m2	A2: 967m2 A3: 539 m2 A4: 0 m2 A5: 224 m2 D2: 77 m2		
				Net B1(a): 458 m2 A1: 1,263 m2 A2: 189 m2 A3: 180 m2 A4: -1,265 m2 A5: 243 m2 D2: 61 m2	Net B1(a): no data A1: -65 m2 A2: 810 m2 A3: - 171 m2 A4: -870 m2 A5: 224 m2 D2: 77 m2		
					2006/07: Gross B1(a): 3,892 m2 A1: 635 m2 A2: 169 m2 A3: no data A4: no data A5: no data D2: 1,000 m2		
					Net B1(a): 3,102 m2 A1: 236 m2 A2: -390 m2 A3: -171 m2 A4: no data A5: 381 m2 D2: 885 m2		
					2007/08 Gross B1(a): 665 m2 A1: 2,163 m2 A2: 500 m2 A3: 633 m2 A4: 340 m2		

Ref	Торіс	Objectives	Indicators	Results	Trend comparators	Borough wide targets	Source & monitoring
					A5: 381 m2 D2: 7,103 m2		
Eco2	Evening		Evening economy – available		Net B1(a): 459 m2 A1: 265 m2 A2: -165 m2 A3: - 623 m2 A4: -70 m2 A5: 381 m2 D2: 5,218 m2 See above	Increase in Lewisham	Annual Monitoring Report
	economy	managed evening economy	floorspace Amount of completed leisure and A3 floorspace			Town centre	
Eco3	Resilient economy	centre is capable of adapting to changes				Increase year on year	Annual Monitoring Report
		in the economy and environment	-	2010 - 6,500 sqm retail vacancy (8%)	2010 average vacancy (national) = 11.5%	Decrease year on year	
Eco4	Local business	To increase density of local business	rate	2007: 5,390 Registration: 850 Deregistration: 450	2004: 4,595 2006: 5,065	Year on year increase	Companies House
			Percentage of small businesses in an area showing employment growth	2006/07 10.6%		2009/10: 9.5% 2010/11: 9.5%	LAA, NI 172
			floorspace	B1: 1,775 m2 Net	2005/06: Gross: B1: 1,223 m2 2006/07: Gross: B1: 3,892 m2	No net loss	Annual Monitoring Report - Core BD1

Ref	Торіс	Objectives	Indicators	Results	Trend comparators	Borough wide targets	Source & monitoring
				See specific figures for A2, B1(a) above	2007/08 Gross B1: 1,209 m2 Net		
			loh donoitu	2008	B1: -5,127 m2	No reduction	ONS/NOMIS
				2008 Density: 0.43 (77,000 jobs)	2008 London: 0.94 GB: 0.83	No reduction	UNS/NOMIS
co5	opportunities	To increase access to local employment and reduce local unemployment	town centre	· · ·	2008 London Full-time: 73.9% Part-time: 26.1% GB Full-time: 68.8% Part-time: 31.2%	Increase in employment rate	ONS/NOMIS
			age who claim unemployment	10/2008- 9/2009 Economically Active: 145,400 (77.9%) Unemployed: 12,700 (8.7%)		Decrease unemployment	ONS/NOMIS
			Number of years unemployed by age			Reduce number of years unemployed across all age bands	ONS/NOMIS

APPENDIX 4: Consultation results

The following table provides a detailed summary of points raised by stakeholders in recent consultation with respect to Lewisham Town Centre. The majority of consultation recorded relates to the programme of engagement which was undertaken during the preparation of the Lewisham Town Centre Development Strategy.

ISSUES RAISED

Consultation from Urban Renaissance in Lewisham project (undertaken in 2002 by Todd Strehlow)

Views on range of options for Lewisham Gateway scheme and TC as a whole. Summarised as follows:

- There is very strong support overall for the principle of the 'Low H' option for redevelopment, with the notable exception of the business community. There is a minority view among residents that the roundabout should be retained.
- In addition to their views on the options, the public expressed views on a wide range of other topics. The four main ones, which emerged time and again across all consultation formats, were:
 - -Widespread dissatisfaction with the roundabout whether from a pedestrians', or cyclists', or motorists' point of view. Most people wish to see the roundabout removed or very substantially altered.
 - Dissatisfaction with the current retail offer in the town centre both its range and quality. Many spoke of the proliferation of sports and discount shops, and lament the lack of a department store.
 - There is very strong interest in seeing a wider range of improvements to the town centre, particularly to the quality of the environment of the High Street (in terms of management, maintenance and traffic) and the range of activities and facilities found there.
 - Environmental factors rank the highest on a range of concerns about the town centre as a whole and future development.
- Many residents would like the quantity of public open space in the town centre to be maximised.
- Widespread view that the centre is simply unattractive.

Further information available.

Steering group meetings (Lewisham Town Centre Development Strategy)

Review of output and project steer

Lewisham Town Centre Walking Audit Event

The consultation event centred around a walking audit of Lewisham Town Centre, where participants were asked to identify the key problems in the area and dreams for the future. Following the walking audit, workshops were held to identify solutions that would enable the problems to be addressed and the dreams to be realised.

A number of priorities were identified at this event, including:

- Far greater access should be provided to the rivers within Lewisham;
- Trees and green spaces should be promoted throughout the town centre;
- Frontages should be improved, particularly in Ladywell and facing onto the sculpture park;
- Existing landmark features should be improved and upgraded;
- Signage should be upgraded and improved throughout the town centre;
- Lewisham Gateway features should be established;
- A brand or corporate identity should be developed for Lewisham which is used in all street furniture;
- Upgraded public highways with more activity and vibrancy;
- Pedestrian linkages across busy public highways should be improved;
- General improvements to the pedestrian environment throughout the town centre;
- Provision of sports and leisure facilities for all cultures and ages;
- The market represents a key opportunity for enhancement.
- The introduction of more cafés, restaurants and leisure facilities within the town centre; and
- A better choice of shops including more department stores.

See Consultation report for further details.

Spreadsheets also available for:

- exact contents of post-it note exercise for Dreams workshop; and
- all people who were formally invited to attend.

Lewisham Information Day

Representatives of the consultant team attended Lewisham Information Day from 10am to 6pm on Friday 26 March. A number of different exhibitors displayed information at the event which took place in a marquee adjacent to the street market on the High Street. A small display was produced which summarised the aims, objectives and opportunities for Lewisham Town Centre Development Strategy. Accompanying the exhibition was a short questionnaire seeking to find out peoples views regarding potential themes for development. Members of the consultant team and Council officers were available to discuss the project with people throughout the event.

Feedback at the event was extremely positive, with a strong sense of commitment to the town centre and the potential to make improvements. The exhibition and questionnaire were also posted on the project website (www.lewishamtowncentre.co.uk).

48 people completed and submitted questionnaires which have subsequently been analysed and fed into ongoing wider consultation.

The main focus of the questionnaire was to establish the level of priority which people attached to various thematic development opportunities. These priority areas were:

- Environment;
- Economy;
- Transport; and
- Residential and community.

Respondents were asked to select a number from 1 to 4 depending on how important they considered the development opportunity to be (1= Not important; 2= Don't mind; 3= Quite Important; 4 = Extremely important).

Analysis of the questionnaires demonstrates that participants consider that Lewisham town centre would benefit from all potential development themes attaching varying degrees of importance to these. In order to rank the development themes, each theme has been given a score depending on the number of people who considered it to be 'Not important', 'Don't mind', 'Quite important' or 'Very important'. The table below uses a points system to rank themes in order of priority.

Rank	Category	Theme	Score
1=	Improve community safety	Residential & Community	100
1=	Improvements to the High Street environment	Environment	100
3	Improve the pedestrian environment	Transport	90
4	Create new green spaces	Environment	87
5	Improve access for elderly and disabled people in the town centre	Residential & Community	86
6	Improve Lewisham's shopping	Economy	83
7	Provide new facilities for young people	Residential & Community	73

ISSUE	ES RAISED		
8	Provide new community facilities	Residential & Community	71
9	Provide better links across the town centre	Transport	70
10	Improve the road network around the town centre	Transport	69
11=	Create more places to sit and relax	Environment	65
11=	Provide more leisure opportunities	Economy	65
12	Develop a vibrant evening economy	Economy	62
13	Enhance Lewisham's Rivers as a focus for the town	Environment	60
14	Improve the cycle network	Transport	54
15	Create new high quality residential neighbourhoods	Residential & Community	48
16	Provide more space for small businesses	Economy	47

For further detail see consultation report.

Spreadsheets available showing full questionnaire responses (questionnaires anonymous)

Letters to landowners

Responses resulting in meetings are listed below:

Stakeholder meetings (Lewisham Town Centre Development Strategy)

As part of the consultation process, a number of meetings were undertaken with stakeholders. A number of issues were raised which are summarised below:

Lewisham Gateway development

- Development strategy will help to integrate areas which fall outside the sphere of the Urban Renaissance in Lewisham initiative Development potential

- Feedback from landowners conveyed a sense of optimism for the town centre
- Debenhams viewed as a trigger for higher quality retail

- Cinema and high quality fashion outlets would be welcomed
- Opportunity at southern end of High Street around Molesworth Street junction
- Commercial opportunities relating to proximity to Canary Wharf
- Ladywell is an asset and 'Ladywell Village' provides an opportunity to encourage development of niche uses and the restoration of historic properties in the area.

Design and scale

- High density but sufficient outdoor space
- Encourage people to linger, not pass through
- Link between Lewisham Gateway and High Street is critical
- Open up rivers
- Emphasis on sustainability including mix of uses on sites (retail and residential)
- Residential development is a vital component for the Town Centre

Lewisham's rivers

- consideration of flooding as a constraint
- restoration of rivers
- opening up rivers, increasing pedestrian access
- naturalisation works in appropriate locations

The Lewisham Centre

- Shopping centre performing well
- Leisure Box facility on upper floors is a development opportunity
- Presence of Shopmobility should be retained

Evening Economy

- More diverse evening economy with cafes, bars and restaurants

High Street, shopping and market

- Shops and street markets are priorities, and vibrancy and range should be protected and enhanced
- More strategic vision for market with a coordinated approach to services (see table below)
- Better demarcation between pedestrian and vehicle space

Transport

- Good links are an asset
- Poor pedestrian environment with opportunities for better walking and cycle links
- Waterlink Way and improved access to rivers present an opportunity

Community issues

- Affordable and accessible facilities for young people are crucial
- SRB funding for a 'community asset' is available

Green space

- Green space is lacking and it is important to create more formal open space and green elements within individual developments

Council officer led briefing on key town centre sites in brief in addition to brief.

- Informed Cllr Moore of LTCDS context including consultation

- Confirmed importance of consulting with SRB board members and board as a whole

- Informed consultant team of political sensitivities of certain sites and issues (e.g. leisure centre provision, schools provision, market)

Council feedback on priorities Transport

Various options/issues for Town Centre:

- Management scheme fo Lewisham High Street and Lewis Grove;
- Congestion is a problem;
- Pedestrian safety issues;
- Reduce bus traffic congestion in High Street;
- H junction and re-configured roundabout through interchange redevelopment
- Review Sundial roundabout

Discussion about potential for expansion in new or existing site(s) in Lewisham Town Centre and other parts of the borough.

Context

Emphasis on Thames Gateway context

Lewisham Gateway site

Should interact with appointed Lewisham Gateway team. It is the right approach not to be constrained by the indicative urban design of the Lewisham Gateway.

Key issue is how to get from station/DLR to the High Street. Potential for bridge or underpass.

Other key issues

Sustainable living policy determines a wider definition of the town centre.

Town centre has high PTAL and there is potential to intensify public and private residential areas.

It was agreed that the identification of potential sites for intense uses is a positive step at this stage of the project.

Encourage an active frontage on Molesworth Street

- Current baseline position in centre (e.g. rents)
- Car parking capacity, potential to increase
- High Street units are in individual freehold
- Support the market and any improvements
- Potential for active frontage on Molesworth Street limited by practicalities of servicing/storage arrangements in current unit configurations
- Potential for redevelopment of leisure box
- Traffic, potential to improve access to centre car park
- Support improvements to evening economy
- Discussion about aspirations for Shopping Centre (which is now in new ownership)
- Important to consider LTC beyond the Lewisham Gateway
- Potential for radical alterations to road and rail network
- Animate Molesworth Street (more active frontage, or not possible, more active entrance/exit points)
- Three assets / good things / selling points of the town centre
 - ✓ Street market popular, vibrant, nice mix of products, gives town centre a buzz
 - ✓ Retail mix is popular with locals, vibrant
 - ✓ Public transport links
- Three greatest liabilities / problems / shortcomings of the town centre
 - Street market! Needs more strategic vision, creates mess & refuse, needs upgrading, signage, needs traffic order to stop improper parking, sort out compactor
 - Lighting especially in market area, forms part of perception of the town centre in evening as an unsafe place; wasted opportunity
 - ✓ High Street traffic management especially, clogged up with buses and cars; may always be conflict but current plans are a step forward progress
- Three top priorities for the town centre?
 - ✓ Continued investment

- ✓ Raise profile of town centre; change perception among punters
- ✓ Sort transport problems, especially for pedestrians
- Lewisham town centre in 10-15 years
 - ✓ Hopes that overall objectives of SRB will have been achieved
 - ✓ Market still here and upgraded
 - ✓ Still recognisable but greatly improved
 - ✓ Need a 'closure' of the vision implemented, practical, attention to detail, "finished and signed off"
- Views development sites
 - ✓ Cinema!
 - ✓ Improved access for disabled people, hope to achieve this on back of Lewisham Gateway scheme
 - ✓ Via town centre management and section 106 new entities to address strategy and community concerns
 - ✓ Sites for more upmarket fashion
 - Sites for business incubation, start-up offices there are hardly any now, especially needed for ethnic minority businesses
 - ✓ Model Market is neglected hopes will stay but be upgraded; perception that it's not safe (not the reality)
 - ✓ Would be a shame if the southern end of shopping centre (& Model Market) was just demolished and replaced with a big new scheme
- Views on scale of development
 - ✓ Generally OK with scale of Lewisham Gateway and similar schemes
- Specific hopes for the Urban Design Framework
 - ✓ Pleased that it's being done
 - ✓ Helps to tie in areas that aren't the central focus of Urban Renaissance / SRB
 - ✓ Good timing
 - Need a co-ordinated approach to the area, look at issues that can't be dealt with by Urban Renaissance especially the south end of the town centre, Lee High Road businesses, and those who suffered through Lewisham 2000
- Other ideas and issues
 - ✓ Market what it needs: sort traffic order, new stalls, new canopy(ies), lighting, signage, sort refuse

Site potential for Thurston Road, and general discussion regarding LTC

General progress overview by UP.

Noted that many board members would be consulted on a one-to-one basis (see other stakeholders)

- Three assets / good things / selling points of the town centre
 - ✓ Rivers chance to enhance the environment
 - ✓ Lots of people coming into the area, passing through but we're not taking advantage of them
 - ✓ Market though needs a 'bit of a lift'
- Three greatest liabilities / problems / shortcomings of the town centre
 - ✓ Car parking sheer lack of it; concern at new facilities not having enough or any (e.g., new police station)
 - ✓ Rivers challenge of flooding
 - ✓ Lack of department store
 - ✓ Quality of shops not up to scratch
- Three top priorities for the town centre?
 - ✓ Leisure centre & sport something for young people (queries what facilities Lewisham College would have?)
 - ✓ Department store hopefully Debenhams will come
 - Evening economy likes Fulham Broadway triangle development (multiplex, restaurants)
 - ✓ Budget hotel maybe e.g., Holiday Inn Express
- Lewisham town centre in 10-15 years
 - Lots of enthusiasm 'A Number 1 Town competing with the best' like the West End, Bluewater, Bromley, Lakeside. Debenhams is essential to start this off, lead to a better class of shop.
 - South end of shopping centre needs something but we also need to retain some specialty outlets (both there and throughout the centre).
 - ✓ Does not want a town that's the same as everywhere else. Need an individual personality, but not certain how to achieve this.
- Views development sites
 - ✓ No comment.
- Views on scale of development
 - ✓ Generally OK with the scale of development proposed, for example on the Lewisham Gateway site.
- Specific hopes for the Urban Design Framework
 - \checkmark Put Lewisham back on track to be what it was 30 years ago.
- Other ideas and issues
 - A model would help people to visualise how X, Y, Z is going to happen.

- Three assets / good things / selling points of the town centre
 - ✓ Market
 - ✓ Rivers one occasionally sees them, but then not sure where they go
 - ✓ Waterlink Way
- Three greatest liabilities / problems / shortcomings of the town centre
 - ✓ Pedestrian routes poor, busy streets to cross
 - ✓ River currently just a drainage channel, not much to look at opportunity to break down walls such as at Quaggy Gardens
- Three top priorities for the town centre?
 - ✓ Improve appearance of rivers
 - ✓ Real opportunity in Lewisham Gateway site to open up rivers
 - ✓ Improve / manage flood risk
- Lewisham town centre in 10-15 years
 - ✓ Thriving, attractive centre
 - ✓ Not just a place to get in and out and leave quickly, but enjoy and linger
 - ✓ Clearer to navigate and cross roads and railways
- Views development sites
 - ✓ Ladywell low scale development in keeping with Victorian context
- Views on scale of development
 - ✓ No comment.
- Specific hopes for the Urban Design Framework
 - ✓ Establish key principles
 - ✓ Highlight importance of rivers
 - ✓ Clear commitment to the riverside treatments
 - ✓ Aspiration to improve the rivers
 - ✓ Pedestrian routes along the rivers
 - ✓ Manage flood risk
 - ✓ Rivers not an afterthought, but made the most of from the start

- Other ideas and issues
 - ✓ Natural river bank would be ideal, but open to ideas
 - ✓ Possibility of a 2-stage channel with various uses perhaps including footpaths which might flood at high water levels
 - ✓ EA has been happy with the process so far; they've been involved and consulted
 - Need access along the rivers for maintenance 8 metres either side is the standard to aspire to this zone should be free of permanent solid obstructions; public access is acceptable within the 8 metre zone
 - ✓ Lidl, Lee High Rd seeking naturalisation works and a decrease in overshadowing, negotiations seem to be going OK
 - ✓ Seek break out of Quaggy at police station, or at least some surface features to show that it is there
 - ✓ Have been major works nearby, e.g., Sutcliffe Park, also studies of Lee High Road
 - ✓ EA seeks opportunities as development comes along
 - ✓ Is the duty of riparian owners to maintain flood defence and not block the flow; EA inspects, can give grant in very exceptional cases
 - EA's recreational duty access along rivers, seeking new routes; most EA funding is just for flood defence works, but work successfully in partnership
- Three assets / good things / selling points of the town centre
 - ✓ Market potential for improvement, e.g., cover, diversify goods on sale... a good base to build upon
 - ✓ Good public transport routes and connections
 - ✓ Diverse population some interesting shops, potential for more
 - ✓ Tesco as an anchor, also provides parking
- Three greatest liabilities / problems / shortcomings of the town centre
 - ✓ Car access and parking is very limited, but addressing this may clash with residents' needs
 - ✓ Aesthetics the area looks a mess, a mix of styles, lack of green space
 - ✓ Quality of shopping offer they come because it's cheap, not due to quality or bulk
 - ✓ Wasteland between interchange and shopping areas Lewisham Gateway scheme should address this
- Three top priorities for the town centre?
 - ✓ Link Lewisham Gateway to shopping area, plus anything to make area more pleasant, green; open rivers up; art
 - Improve quality of shopping offer more upmarket, more diverse provide more reason to linger, including cafes and restaurants; more 'continental'
 - ✓ More people living in the area, esp. families, but they need to feel safe; need to counter yob culture
- Lewisham town centre in 10-15 years
 - ✓ More vibrant centre, niche shops, more places to linger and socialise, interaction between communities
 - ✓ Focus on making Lewisham an attractive residential area don't put all our eggs in the retail basket as trends may change
 - ✓ More green
 - ✓ First class architecture something to come and look at so that 'the anonymous centre becomes remarkable'

- ✓ Less reliant on cars, pedestrian friendly, good balance with public transport
- Views development sites
 - ✓ Model Market improve access and visibility; 'agnostic' on whether to improve what's there or redevelop
 - ✓ Ladywell Baths would like leisure centre to survive in place, is a better location for many residents; any new centre must be affordable and easy to get to
 - Ladywell Village there has been some opposition to a new secondary school in Ladywell; potential for niche restaurants and bars; village feeling; build on strengths
- Views on scale of development
 - ✓ Should be of a human scale, not like the police station or shopping centre
 - ✓ The most interesting places have evolved organically
 - Should be sustainable by being underpinned by residential development, not just retail-led; must be convenient and walkable and facilitate local interaction
 - ✓ For a 'continental' centre one must accept high density
- Specific hopes for the Urban Design Framework
 - ✓ Nothing specific
- Other ideas and issues
 - \checkmark Noted that the Walkabout attendees were not representative of the ethic mix of the area
 - Noted that in the recent campaign, bus overcrowding and unreliability were big issues. Education did not feature much in the campaign, as might have been expected.
 - High Street high accident rate; fears currently proposed scheme may not deal with the volume of traffic, will need to monitor; high concentration of bus traffic there, and Lewisham generally
- Discussion relating to potential for Gilmex site at Conington Road and wider LTC.
- Possibility that existing uses will relocate
- Potential for residential-led mix (to complement adjacent Venson site)
- Noted that Tesco are also considering options for their adjacent site

- Discussion relating to Bridgehouse Trust owned land in LTC (Model Market and units on Engate Street)

- Potential for 'southern gateway' development, to create a balance to the interchange development

- Complex leaseholder scenarios

- Three assets / good things / selling points of the town centre
 - ✓ Easily accessible by transport
 - ✓ 'Has most shops I want'
 - ✓ Good market
- Three greatest liabilities / problems / shortcomings of the town centre
 - Without things for young people, they will get frustrated and anti-social behaviour could result. Currently no venue to meet, and just two outreach workers. There will be more young people hanging about in any event, with the new Lewisham College campus. Facilities must be affordable for young people. Plans she's seen so far may be missing these elements; fear of not including them.
 - ✓ Shops take space on pavement, hinder access, possible threat to market
- Three top priorities for the town centre?
 - ✓ Develop a community asset, with £600k set aside
 - ✓ Things for young people
 - ✓ Bring in people through consultation
- Lewisham town centre in 10-15 years
 - ✓ 'Will be fabulous and attractive!'
 - ✓ Will be tidied up, stations improved, pedestrianised area, better shops; there is hope for the town centre
- Views development sites
 - ✓ Some existing businesses will lose out, by not being able to compete with things in the new developments
- Views on scale of development
 - ✓ Concern about whether we might be building the ghettoes of the future outlook good for 10-15 years, less sure about 30 years; not enough family accommodation
- Specific hopes for the Urban Design Framework

✓ That it take on board the views aired at the Walking Audit and elsewhere

• Other ideas and issues

- Thought we could do some extra mini-walking tours/audits as part of the consultation, covering different parts of the centre of different groups; otherwise happy with consultation process for the study, does not see need for other additional work
- ✓ Regularly gets 25+ people for her 'Lunch, Munch and Listen' sessions for over 55's
- ✓ Will start 'Early Evening Express' sessions also, aimed at commuters / those who are busy during the day
- ✓ Malcolm Exon new URL board member (United Reformed Church)
- ✓ Circle 33 manage the central Lewisham council housing stock
- ✓ Wardens are pivotal in the town centre on site every day, they need to be well informed and up-to-date (Eden Geddes, head of town centre team)
- Concern about future of Shopmobility people need to be able to get around; Shopmobility has many users who bring in the £; only scheme in London which provides a helper to go around with you; they currently have a good deal from Slough rent free plus maintenance
- ✓ Liked the Walking Audit very much; was interested to see how close the views were between a wide range of interests
- ✓ Newsletter to 8,500 going out 10 June
- Potential for 'Community Asset' to be located in town centre through SRB funding (budget £600K). Possible locations include:
 - The Lee Moor Centre (Clarendon Rise);
 - Top of the library;
 - Sundermead park (SRB);
 - New central development; or
 - Riverdale building on Molesworth Street.

Peter Head, a member of the London Sustainable Development Commission facilitated a Sustainability Workshop in Lewisham on Tuesday 25 May. This session was attended by a range of Council officers and other representatives, and provided an introduction to the Framework, and demonstrated how it can be used to inform joined-up creative thinking. This was undertaken using the Framework's four principles of sustainable development to guide the workshop.

The results of the brainstorming session are summarised with respect to each of these principles below:

Taking responsibility

"Sustainable Development depends on everyone taking responsibility for their own actions, and being aware of the impact of those actions on other people and the environment."

Consideration of the potential impact of proposals, the identification and participation of stakeholders in the planning process, long-term thinking, and a sense of ownership are essential components of sustainability. Attendees at the workshop considered that a comprehensive consultation process would engender a strong sense of ownership amongst a wide range of stakeholders, and it was recognised that consultation was a central component of the project programme.

There is also an emphasis on creating a sense of ownership of the Development Strategy across a wide range of departments in Lewisham Council, giving the document greater weight at a strategic and practical level.

Developing Respect

Developing respect relates to recognising diversity, and responding to the needs and aspirations of the community. The Sustainability Framework supports the creation of vibrant communities which are safe and defined by a strong sense of participation at a local level.

The Lewisham Town Centre Development Strategy has placed an emphasis on understanding the local community with an extensive programme of consultation, and socio-economic research. It was acknowledged that the borough's diversity has engendered a culture of tolerance and acceptance and that this should be celebrated.

It was noted that the Development Strategy should respect scale and character, with Ladywell and Lee High Road being prime examples of areas in the town centre with strong identities which should be enhanced by new development. The market was also identified as a major destination in the town centre, and an important cultural feature as well as an economic one.

Managing Resources

Managing resources reflects the environmental and physical aspects of sustainability, particularly with respect to biodiversity, open spaces and the built environment. This theme also describes the prudent, efficient and effective use, recycling and disposal of resources.

It was noted that aspirations for new residential communities in the town centre would contribute to a sustainable use of resources in the Town Centre, which is defined as a Sustainable Living Area (SLA). SLAs are zones where high density residential development is encouraged within walking distance of local facilities and public transport connections. SLAs can contribute to a reduction in demand for travel. Another aspect of the sustainable management of resources is the provision of high quality spaces, working with natural areas such as rivers. The Development Strategy will seek to provide such spaces through consultation and an in-depth urban design analysis.

Getting Results

Getting results emphasises the importance of achieving progress across a wide range of objectives including social, economic and environmental issues; delivering innovation; and providing access to services, facilities, housing, green space, good quality food, and cultural and leisure activities.

It was noted that the Development Strategy would be instrumental in this respect, providing a context for joined-up strategic thinking. The consultation process has established a dialogue with some key landowners, and developing effective partnerships with the private sector will be central to the delivery of key proposals within the strategy. The strategy will also provide the Council with a tool to achieve a desirable and sustainable mix of uses and improvements in Lewisham, and a mechanism for maximising planning contributions through s.106 agreements. The document will define a context for new houses, jobs, services, open spaces, leisure facilities and new development and will set a context for new development to be delivered to the highest possible quality.

The strategy will make links to other existing initiatives, situating them in a broader town centre context and thereby providing additional support.

- Lewisham market is one of very few six-day a week markets in the UK
- Safety on the High Street is a major priority for traders, who are aware of high incidence of accidents involving pedestrians. They believe that this is caused in part by unclear demarcation between pedestrian and vehicle space, and by buses traveling at speed down the High Street
- The traders are keen to see some investment in stalls in the market, and would welcome the extension of the shopfront grant scheme to cover market stalls
- There are issues associated with infrastructure in the market the water and electricity supply and lighting arrangements were all put in as temporary measures and are in need of replacement and upgrading
- The traders expressed concern at the shortage of parking facilities in the town centre, both for traders and members of the public. There is concern that the Lewisham Gateway and Debenhams developments will exacerbate this issue, as some parking will be lost, and congestion will worsen.
- Safety is the key issue in determining how well used car parks are in the town centre. It was acknowledged that the Riverdale Centre car park has been refurbished and improved, but it was thought that this should be better promoted, as some customers perhaps still associate this car park with the poor reputation it had prior to refurbishment and are therefore reluctant to use it.
- The traders expressed opposition to any potential proposal to alter the layout of the market, indicating that the existing layout is thought to work well, and that there would be concern about some traders having to move to less prime pitches, and a new layout discouraging customers from walking the full length of the market.
- The traders would like to see a permanent canopy in the market to protect customers from inclement weather and provide a more modern shopping environment. It was noted that a canopy had been designed as part of the Lewisham 2000 scheme, but that funding had not been secured.
- The traders would welcome investment in the stalls to provide a consistent appearance throughout the market
- The traders welcomed the recent introduction of pay and display parking in some areas of the town centre
- The current location of the compactor was discussed, and it was agreed that it is not necessary for it to occupy such a high profile location in the town centre.
- The traders would welcome further facilities to encourage recycling in Lewisham market, and suggested that with the introduction of such facilities it could be branded as 'the most recyclable market in London', providing positive publicity and reducing the need for the compactor.
- The issue of the poor visual appearance presented by the backs of stalls was discussed. The traders thought that this could be improved by the introduction of purpose-built storage units, which would also reduce the number of vehicular trips into the market which are generated by traders replenishing their stock throughout the day.

- Service parking arrangements

ISSUES RAISED - Views of stall backs and compactor - Toilet provision - Canopy for market - Power facilities - Potential to consider market layout Three assets / good things / selling points of the town centre Natural assets & geography; rivers \checkmark ✓ Transport links ✓ People – mixed and friendly, makes for an interesting, safe and enjoyable place Three greatest liabilities / problems / shortcomings of the town centre • ✓ Pedestrian area doesn't work – mix of buses and people space; ill defined; unsafe ✓ No department store ✓ Rivers look like drains, detract from the urban landscape in their current form Three top priorities for the town centre? ✓ Restore rivers, bring back to life, can be attractive and make Lewisham unique \checkmark Smarten up area – it's untidy and unkempt, such as its paving, bins, posts ✓ More open space where people can sit out and feel comfortable Lewisham town centre in 10-15 years ✓ Desirable place to live (already is!) – and also perceived to be ✓ Desirable place to work and shop

- Views development sites
 - Lewisham has a vibrant voluntary sector would like them to have a visible presence in the commercial area (not just hidden around the back, etc). This could be a central premises with space for groups, offering services, provided right where people are going, centrally located; people should know of their existence and importance
 - ✓ Cinema, swimming pool would like a mixed development but not sure of location for these facilities
- Views on scale of development
 - Strong gut feeling against tall buildings / going too high. Feels strongly that one reason Lewisham feels safe is its lack of tall buildings. They might affect people's feelings, actions.

- ✓ Not opposed to high density but there needs to be good outdoor space that people can feel comfortable in
- ✓ Danger of destroying the place if we go too high or too dense; be careful not to destroy our natural advantages
- Specific hopes for the Urban Design Framework
 - ✓ It is really, really important to involve the people who live, work and shop here only by understanding them will the plans work
 - ✓ Hopes developers see the commercial advantage in creating attractive space
- Other ideas and issues
 - ✓ Draconian slowing of traffic on main roads thinks traffic might flow better anyway and would help the feel of the place
 - Combine the rivers with footpaths have low level footpaths near the water so people can get down there; would be accessible most of the time and be available for flood catchment when needed
- Three assets / good things / selling points of the town centre
 - ✓ Market been there a long time, a big asset
 - ✓ High Street very good at moment, could be much better
 - ✓ CCTV cameras people are not as afraid to go out
 - ✓ Wardens
 - ✓ No-drink zone
 - Community projects nice to see things happening; already good sense of this, has improved in the last five years "long way to go, but people are talking about how good it is to be in Lewisham"
- Three greatest liabilities / problems / shortcomings of the town centre
 - ✓ High Street traffic lots of elderly trying to cross; vans blocking access; needs to be sorted; need to have clear rules laid down and stick to them
 - ✓ Shops goods on pavement
 - ✓ "Not a great deal wrong with Lewisham"
- Three top priorities for the town centre?
 - Something for young people, esp. Monday to Friday afternoons when they come out of school; something to amuse, divert, keep out of mischief; can be intimidating for older people
- Lewisham town centre in 10-15 years
 - ✓ Will be vastly improved
 - ✓ Nice place to live (is now, will remain so)
 - ✓ Should always look to make improvements, not be stagnant
 - ✓ Look for better bars, culture keep people in Lewisham

- Views development sites
 - ✓ No specific comment
- Views on scale of development
 - ✓ OK with what he's seen of the Lewisham Gateway proposals "not obnoxious looking"
- Specific hopes for the Urban Design Framework
 - ✓ To make Lewisham a better place
 - ✓ Hope to maintain standard / pace of improvement
- Other ideas and issues
 - \checkmark Hope developers have a long forward outlook
 - ✓ Lewisham 2000 did not make much impact
 - ✓ Good to get people interested always seem to keep getting harder to do this; thinks Carole Long does a very good job
 - Make sure smaller businesses don't go out of business because of the big new ones they've kept Lewisham going all these years; think of the small people
 - ✓ Surprised young people don't go into the Leisure Centre more
 - ✓ Diversity of culture in the area is "fabulous"
- Three assets / good things / selling points of the town centre
 - ✓ Easily accessible, especially by bus and rail less so on foot
 - ✓ Market is "a plus" a great add-on to the centre
 - ✓ Pedestrianised area can put on events
- Three greatest liabilities / problems / shortcomings of the town centre
 - ✓ Roundabout "awful thing"
 - ✓ Known as "Pound shop city" lack of really good shops, poor compared to Bromley, let alone others
 - ✓ Bus / pedestrian conflict in High Street in an ideal world would be completely pedestrianised
- Three top priorities for the town centre?
 - Must be seen as "fashionable and classy". Other places have changed in the last 20 years why not Lewisham? Don't want it to be seen as downmarket. Should be a place to come for shopping, cinema, eating out, leisure... Need to increase loyalty of existing catchment.
 - ✓ Needs a mix of uses to keep it open it's dead at night

- ✓ Should be no barrier between interchange and town centre
- ✓ Green space, open up rivers, make environmentally pleasant
- Lewisham town centre in 10-15 years
 - ✓ Back to level of 'metropolitan centre', we should try to get there
 - ✓ Need leisure, restaurant, cinema all the aspirations articulated in the SRB bid
 - ✓ The Lewisham Gateway scheme finished, sorted
 - ✓ If we get the current projects right, they should last for 20, 30 years or longer
- Views development sites
 - ✓ Don't want to lose Tesco or other major retail
 - ✓ Big winners will be those who get into the Lewisham Gateway scheme
 - ✓ No firm views on where certain uses should go
 - ✓ Wants affordable housing included
- Views on scale of development
 - ✓ If high rise is sought after, there should not be a problem; all about balance
 - ✓ Scale of Lewisham Gateway looks good
 - ✓ May be some trade off between green open space and development
 - ✓ Don't want concrete jungle but must accept that developers need to make money
 - ✓ All depends on the design this is the tricky bit!
- Specific hopes for the Urban Design Framework
 - ✓ Want to encourage people and businesses in
 - ✓ Realistic and sustainable
 - ✓ Something to hope for
 - ✓ Must get it right, and not decide later that we want to pull it down!
- Other ideas and issues
 - ✓ Covered above
- Three assets / good things / selling points of the town centre
 - ✓ Market
 - ✓ Interchange / transport links

✓ DLR in particular

- Three greatest liabilities / problems / shortcomings of the town centre
 - ✓ Traffic volume makes very pedestrian unfriendly. Biggest problem is the sheer fact of the A20 and A21 meeting here.
 - ✓ Lack of high-profile retail it's "not the most sophisticated town centre"
 - ✓ No leisure amities / facilities
- Three top priorities for the town centre?
 - ✓ Improve rivers
 - ✓ Improve pedestrian access
 - Improve standard of design it's "all horrible". Need urban design / development which is appropriate to Lewisham and not just "ego driven". All about "liveability and workability".
 - Make Lewisham a satellite of Canary Wharf, in terms of offices and services (as had been envisaged years ago). Town centre should not just be retail-based, but be a major place of employment
- Lewisham town centre in 10-15 years
 - ✓ Hope it's a place where people want to be, live
 - ✓ Should be one of he top desirable boroughs in the South East
 - ✓ A place where people want to go, a hub of activity
 - ✓ Location for business and industry
- Views development sites
 - ✓ No specific views on the role of individual sites
 - \checkmark All down to economics but we must respond positively when applications come in
- Views on scale of development
 - ✓ Development is bound to be dense, but will the quality be good enough
 - ✓ Might be better to lose some floorspace if we could create a better environment
 - ✓ Smaller scale in some cases could actually be more valuable
- Specific hopes for the Urban Design Framework
 - ✓ Would like to see green roofs feature
 - ✓ Address nature conservation and wider sustainability issues
 - ✓ Enhance public amenity
 - ✓ Flood amelioration
 - ✓ Interconnection of green space a 'green grid'. Can each development add something positive to the green grid?

✓ Series of pocket parks

• Other ideas and issues

- ✓ Would be great to deck over the roads, "just get rid of them"
- ✓ Roofs of various heights some could allow public access
- ✓ Make it "one of the most sustainable town centres in London"
- ✓ Green space should be part of any planning application
- ✓ Access from station area towards Greenwich and estates north of the station important too
- ✓ Roof spaces need to be activated this is in the SPG but is "tame" and could go further
- ✓ Consider the Swedish 'green area factor' model as means of judging sustainability of development proposals

Meeting between LTCDS consultant team and representatives of MFI, Allied Carpets and Workspace Group discussing potential for Loampit Vale area.

Comments from www.lewishamtowncentre.co.uk

Several comments have been received to date on the Development Strategy's project website. A key concern was consideration of 'green' transport links such as cycling and walking. One stakeholder was supportive of the expansion of the existing bus stand area and redevelopment into a proper bus station, or redevelopment for new uses such as retail and offices.

The existing retail offer is perceived to be unsatisfactory due to a lack of specialist and higher order comparison goods. Certain retail units in the High Street are also perceived to be scruffy and untidy, and refuse collection was identified as an issue. An aspiration was expressed for the town centre to compete with nearby developments such as Canary Wharf, with a greater choice of quality clothing, footwear, eatery and independent retailers to attract money and consumers, and make the town a more vibrant place to live and work.

One comment praised the new civic space in the Lewisham Gateway development but expressed concern that this area would be aesthetic rather than functional. A continental mix of open air dining, drinking and art/craft stalls would assist in the creation of a more vibrant and active space which would attract local residents and visitors alike.

Full list of e-mails available.

Lewisham Town Centre Area Action Plan

(a) Sustainability

- Sustainability appraisal for the Core Strategy and AAP should be consistent

- AAP may have a more specific expression of generic objectives. A consistent framework is important as it will enable resources and information to be shared at the monitoring stage.

- sustainability appraisals will be useful as a tool for proposals and options.

- about 25 objectives

- Where possible the Sustainability Appraisal and evidence base should draw on baseline information from a range of sources such as the Health Impact Assessment for the Lewisham Gateway.

(b) AAP boundary

- LTC AAP provides an opportunity to review the boundary which is currently defined within the adopted UDP.

- various options for this including retention of the existing boundary, or a tighter border relating to the core retail area.

- key purpose of the AAP is to provide a framework for resolving development pressure.

- The Development Strategy demonstrated the possibilities and commercial interest in the town centre's peripheral sites including Lee High Road, Ladywell, and Loampit Vale, especially in relation to the potential for the Lewisham Gateway development to cause a shift in gravity away from the existing retail core.

- The boundary should also include Waterlink Way which is an important aspiration for the town centre.

(c) Lewisham Gateway

- Planning policy relating to the Lewisham Gateway site is set out in the Lewisham Gateway Planning Brief SPG. The Council has appointed a development partner to work on the project and the scheme is being taken forward over the next five years. The AAP will be allocated as a site the AAP (and identified as an option (evidence base used to rule out unviable options)

(d) Proposals sites / site allocations

- Potential proposals are likely to be included for the station area, and peripheral sites

(e) Shopping policy

- existing UDP defines shopping policy in terms of frontage, but an alternative option would be to characterise retail policy with an area-based approach. The frontage method is associated with an objective to protect designated frontage. This method is also understood to reinforce a separation between the two sides of the High Street.

- market would continue to be a priority for the Town Centre

- the Library-end of the High Street should be supported.

- Opportunities have been identified for the following, inclusion of evening economy uses as part of mix of uses in Lewisham Gateway and other Town Centre destinations; and mixed-use proposals with retail at ground floor and residential above;

- a major advantage for the AAP is that policy can be established in advance of the growth of the evening economy on the ground, enabling the resolution of potential

tensions.

(f) Parking policy / Sustainable Living Areas

- certain volume of car parking capacity is required for a retail centre such as Lewisham, especially given the Council's commitment to pursuing 'Metropolitan' status for LTC

- TfL's PTAL approach would need to be considered as part of a review of conventional standards.

- Conservation Area designation will also affect the approach to parking policy.

- suggested that no minimum parking standard should be set. Rather flexibility should be enabled through a maximum standard. Parking and storage continues to be a major issue for traders with shared permits with residents being a potential solution.

(g) Options

The concept of an options appraisal is a theme which will be applied across the AAP

(i) Other issues

As noted above, the market is an important focus for the town centre, and policies relating to this asset will be included in the shopping section of the AAP. The market is a potentially contentious site, and it is possible that the AAP process will not produce a definitive proposal or resolution. However, it was agreed that it would be a focus for the AAP process.

It was noted that a number of generic policies will be covered in the Core Strategy such as Urban Design policy, but certain aspects will be re-iterated within the AAP where necessary. Other policies will include open space, transport, housing and leisure.

It was noted that two versions of the AAP will be produced – a full report and a summary vision which is accessible for local stakeholders. On a more technical issue, it was recognised that all area-specific designations for LTC will need to be graphically represented within the AAP, but cannot be summarised on the overarching proposals map.

Issues and Options consultation Date: September – October 2005

The following bullet points summarise the key findings from consultation on the Issues and Options report (please refer to Issues and Options report for further details on options):

HOUSING

ISSUE LTC1: The Borough has a target of 9,750 additional dwellings to be built by 2016. How can housing need best be met in the town centre?

• Consultees expressed support for all options.

ISSUE LTC2: The Council will seek to deliver and exceed an additonal 9,750 homes to be built by 2016, of which 3,160 will be affordable housing. Should there be a specific town centre affordable housing policy?

LTC2A was the favoured option

ISSUE LTC3: How best can the AAP process promote higher residential densities in areas of high public transport accessibility?

• Respondents support the idea of an integrated approach to transport and housing in areas of high public transport accessibility to promote higher residential densities.

ISSUE LTC4: How should the AAP make provision for the traveller community?

• The majority of consultees felt that the town centre was not an appropriate alternative location for a traveller site.

SHOPPING AND TOWN CENTRES

ISSUE LTC 5: How can Lewisham town centre best move towards Metropolitan Centre status?

• A majority of respondents favoured option LTC5B over option A.

ISSUE LTC6: How can Lewisham town centre's vitality and viability be best supported?

• The most popular options identified during the consultation process were options LTC6C and LTC6D.

ISSUE LTC7: If implemented Lewisham Gateway has the potential to bring wide ranging benefits to the town centre. How should the AAP address the issues associated with Lewisham Gateway?

• The majority of consultees stated a preference for option LTC7D.

ISSUE LTC8: What approach should the AAP take to the designations of core and non-core shopping frontages?

• Option LTC8C is supported by the majority of consultation respondents who wish for a geographical basis in designating retail zones which have scope to integrate a more diverse mix of uses to include evening economy. The GLA respond that the Mayor is likely to favour options C and D, advocating a holistic approach to the town centre.

ISSUE LTC9: How should the town centre's potential for a more vibrant evening economy be managed?

- Respondents support the promotion of evening economy uses in Lewisham town centre.
- Options LTC9C and D were supported by a large number of those consulted.
- Options A and B proved less popular.

ISSUE LTC10: Should the town centre boundary be altered?

• The majority of those consulted responded that option LTC10A was the preferred option.

URBAN DESIGN

ISSUE LTC11: What approach should be taken to the location and design of tall buildings in Lewisham town centre?

• The favoured option as identified through the consultation process is LTC11D. The GLA state that tall buildings should be tested by an assessment against design led criteria.

EMPLOYMENT AND BUSINESS

ISSUE LTC12: What policy approach should be taken to existing established industrial areas and business uses in the town centre?

• Options LTC12C and D were expressed as the most popular approaches to existing industrial areas and business uses in the town centre by consultation respondents. The GLA state that option A is the preferred option and that existing employment uses should be protected, unless a need based study shows that they are surplus to demand.

OPEN SPACE

LTC13: How should the AAP process seek to address open space provision within Lewisham town centre?

• All options are seen to have a role to play in ensuring the provision of high quality open space in Lewisham town centre and the preferred option is therefore a combination of these options.

TRANSPORT

ISSUE LTC14: Should parking standards for new development be reviewed?

• The majority of consultation respondents including the GLA expressed option LTC14B as their preferred option.

ISSUE LTC15: In the context of potential significant growth in retail floorspace in Lewisham town centre, what approach should be taken to the provision of public/shopper parking spaces in the town centre?

 Options LTC15A and B were identified by the majority of respondents as the most popular approaches to the provision of public/ shopper parking spaces. The GLA offer support for option A and Transport for London state that they are in favour of no new additional parking provision within the town centre for new development, encourage the better management and rationalisation of the existing town centre spaces, and support proposals which encourage the use of public transport.

ENVIRONMENT

ISSUE LTC16: How can the AAP seek to protect and enhance the environs of the Rivers Quaggy and Ravensbourne?

• Consultees stated a preference for option LTC16A as did the GLA stating that the restoration of both river channels should be a fundamental requirement of any major development proposals for the town centre.

LEWISHAM GATEWAY

- Consultees agreed on the principle of the area being designated an opportunity area, however no preferred options emerged with respect to site specific details.
- There is ongoing engagement with owners of Lewisham Centre regarding proposals for this opportunity area.
- With respect to the issue of how to support Lewisham Town Centre's vitality and viability, consultees were supportive of options including public realm enhancements, encouraging a greater mix of units in the centre (including residential) and redevelopment at key locations within the High Street to provide marker buildings with a mix of uses. The most popular options however, were to support a greater mix of uses including cafes, bars and other evening economy uses and to make Lewisham a safer place.
- A large majority of consultation respondents also expressed a preference to develop a new role for the southern part of the shopping centre to complement the prime retail.

LEE HIGH ROAD

- Consultees agreed on the principle of the area being designated an opportunity area, however no preferred options emerged with respect to site specific details.
- With respect to Issue LTC 5, consultees supported the option to allocate new sites for retail development with regard to the retail capacity study to help the town centre move toward the floorspace required to achieve Metropolitan Status.

LOAMPIT VALE

Consultees agreed with the principle of the designation of Loampit Vale as an opportunity area; however no clear preferred option emerged from the
consultation process. With respect to the issue of how Lewisham town centre can best move towards Metropolitan Centre status, the majority of respondents
favoured the option of allocating new sites for retail development based on the retail capacity study. This study identified retail capacity in Loampit Vale area,
particularly on the north side of Loampit Vale.

CONINGTON ROAD

• The consultation response was minimal with no single option favoured over any of the others. Tesco responded stating that they remain committed to enhancing their retail offer in Lewisham and are focusing on opportunities to develop their existing store off Lewisham Road. Tesco aim to regenerate the site through the delivery of a larger, improved store. Tesco have indicated that, given the design challenges facing the area, a design competition may provide the greatest scope for an imaginative and high quality produce. Residential development and where appropriate, complementary leisure uses will form a key part of any redevelopment. Tesco support the Council's vision for comprehensive regeneration of the Conington Road area.

ENGATE STREET

• Consultees agreed on the principle of the area being designated an opportunity area, however no preferred options emerged with respect to site specific

details.

• Consultations with respect to the approach that should be taken for existing established industrial areas and business uses, most of the respondents favoured retention of existing employment uses and continuation of identifying Lewisham as the most appropriate location for new office development, however equally favoured the conversion of town centre accommodation to residential use. The GLA stated that existing employment uses should be protected, unless a need based study shows that they are surplus to demand.

PREFERRED OPTIONS CONSULTATION (2007)

The following points highlight the principal feedback on the preferred options consultation which took place in 2007. A detailed schedule of responses will be included as an annex to the Further Options Report in 2011.

- A number of comments on the scope of the AAP in relation to overlap with other documents in the LDF including the Core Strategy. For example, there is no specific policy position on affordable housing within the LTC AAP. In addition, the approach to developer contributions is set out in the Planning Obligations SPD.
- There is potential to include a Lewisham town centre specific flooding policy.
- Clarification is required in relation to the delivery and implementation of the key sites, many of which are coming forward as schemes, or benefit (in part at least) from planning consents.
- Objections to relaxed approach to employment land and Metropolitan Open Land.
- Opportunities for decentralised energy networks and de-centralised power etc to be investigated further as the AAP progresses.
- Sites policies are considered to be over-prescriptive by some consultees. In addition, there was an objection in relation to the use of the term 'Opportunity
 Area' which is already established in policy terms at the sub-regional scale.
- Requests to review the approach to Conington Road, Engate Street and Lewisham Centre.
- Update references to Lewisham Gateway scheme which now has consent.
- The approach to developer contributions in Lewisham is set out in the Planning Obligations SPD. Specific requirements on a site by site basis will be set out in the AAP.
- Strengthen the approach to the evening economy.
- A number of specific and detailed objections or statements of aspiration to the Lewisham Gateway scheme.