52 Jobs Public Notice Oxleas NHS **NHS** Foundation Trust The nineteenth general meeting of the Council of Governors will be held on Thursday 16th December 2010 Hundreds of jobs in from 3pm-5.45pm in the Applegarth Suite Bexleyheath Marriott your area every week 1 Broadway, Bexleyheath Kent DA6 7JZ Only in Jobs Foundation Trust members and the public are welcome to attend Re: ARTHUR COLE

Re: ARTHUR COLE LANGRIDGE decesses nortice is HEREBY GMEN pursuant is Secton 27 of the Trustee Act 1925 that any person having a claim signarit UT sill content of the sector and the COLE LANGRIDGE tab of 136 Moremead Read, Cathori, Landon SEB 311 who died on the 30n date Newther 2008 is hereby required is automatication of Newther 2009 is hereby required is automatication of the Solicho for the Personal Representatives and on or before the Solicho for the Personal Representatives automatication of the Solicho for they shall then here had notice. Land the 24th day of Newember 2010 Events 201 Ewings & Co Solicitors, 148 High Street, Penge, andon SE20 7EU. rs for the Executor

> Goods Vehicle Operator's

Licence KBS BUILDERS MERCHANTS LTD of 657 Wootwich Road, London SE7 8LH is applying for Ecence to use 657 Wootwich Road, London SE7 8LH as an exerction centre for 8 ocods Road, London SE/ 8LH as an operating centre for 8 goods vehicles and 2 trailers. Owners or occupiers of land (ncluding buildings) near the operating centre(s) who believe that their use or arigoment of that land would be affected, should make written momentations to the second sec written representations to the Traffic Commissioner at South Eastern and Metropolitan Traffic area, Hätcrest House, 365 Harehills Lane, Leeds, LS9 6NF stating their reasons, within 21 days of this notice. Representors must at the same time send a copy of their representation to the applicant at the address given at the top of this notice. A Guide to Making Representations is available from the Traffic Commissioner's Office. www.businesslink.gov.uk/ transport


Trust us

to point you

in the right

direction

newsshopper.co.uk



+

LS

Kath Nicholson Dated this 24th November 2010 Head of Law

Duly Authorised officer of the Council



THE LONDON BOROUGH OF LEWISHAM **TOWN & COUNTRY PLANNING (GENERAL PERMITTED DEVELOPMENT) ORDER 1995 (as amended)**

Direction made under Article 4(1) of the Town & Country Planning (General Permitted Development) Order 1995 (as amended) Restricting Permitted Development

Within part of Forest Hill Conservation Area London SE23 NOTICE IS GIVEN that the London Borough of Lewisham (" the Council") has made a direction under article 4 (1) of the Town & Country Planning (General Permitted Development) Order 1995, as amended ("the Order"). The Direction was made on 23rd November 2010.

The Direction applies to the types of development set out in the schedule below, in the part of Forest Hill Conservation Area London SE23 as described in Schedule 2 below.

The effect of the Direction is that permission granted by article 3 of the Order shall not apply to the types of development set out in Schedule 1 below, and such development shall not be carried out within the part of the Forest Hill Conservation Area as described in Schedule 2 below unless planning permission is granted by the Council.

A copy of the Direction and of a map defining the area to which it relates may be seen at the offices of the Council's Planning Services 5th Floor Laurence House 1 Catford Road Catford Road London SE6 4RU between the hours of 9am-5pm Monday-Friday (inclusive).

The Direction shall come into force on the date on which this notice is first published which is 24th November 2010.

Any person wishing to make representations concerning the Direction should do so to in writing addressed to Regina Jaszinski, The London Borough of Lewisham, Planning Services, 5th Floor Laurence House, 1 Catford Road, London SE6 4RU. Such objection shall be received no later than 22nd December 2010

SCHEDULE 1

The following permitted development rights do not apply, where the development would front a relevant location such as a highway, open space or waterway (i.e. the development would be visible from these specified places) unless planning permission is granted by the local planning authority;

- The enlargement, improvement, or other alteration of a dwelling house (Class A, Part 1 of Schedule 2 to the Order) (This includes alterations to windows, doors chimneys and other material alterations);
- 2. The alteration of a dwelling house roof (Class C, Part 1 of Schedule 2 to the Order);
- 3. The erection or construction of a porch outside any external door of a dwelling house (Class D, Part 1 of Schedule 2 to the Order);
- 4. The provision within the curtilage of a dwelling house of (a) any building or enclosure, swimming or other pool, or (b) a container used for domestic heating purposes for the storage of oil or liquid petroleum gas (Class E Part 1 of Schedule 2 to the Order)
- The provision within the curtilage of a dwelling house of a hard surface for any purpose incidental to the enjoyment of the dwelling house as such or the replacement in whole or in part of such a surface (Class F, Part 1 of Schedule 2 to the Order) (This includes alterations to garden paths);
- 6. The erection, construction, or other alteration of a gate, fence, wall or other means of enclosure within the curtilage of a dwelling house (Class A Part 2 of Schedule 2 to the Order);
- 7. The painting of the exterior of a dwelling house or building or enclosure within the curtilage of a dwelling house (Class C, Part 2 of Schedule 2 to the Order);
- The demolition of the whole or any part of any gate, wall, fence or other means of enclosure within the curtilage of a dwelling house (Class B Part 31 of Schedule 2 to the Order)

SCHEDULE 2

This Direction applies to the following properties within the Forest Hill Conservation

2-148b (even) Wood Vale 1-7 (Inclusive) Langton Rise 1,2 Hill Rise

1,2 HIII Rise 69 Horniman Drive 35, 6-18 (even) Westwood Park 1-3 (inclusive) The Hermitage 62-64, 74-82 (even), 135, 137 173-203 (odd) Honor Oak Road 2a-6 (even) Ewelme Road 2 -34 (even), 1-47 (odd) Benson Road 1, 1,5 -49 (odd) and 2-24 (even) Manor Mount 1 +5 (odd) 2-30 (even) Waldenshaw Road

1, 1,5, -49 (odd) and 2-24 (even) Manor Mount 1-15 (odd) 2-30 (even) Waldenshaw Road 9-15 (inclusive) Pearcefield Avenue 8-30 (even) 3,7,9 19-35 39-49 (odd) David's Road 6-32 (even) 5-15 (odd) Havelock Walk 9-99, 131a-147 (odd), 16-28, 34-138, 142-152 (even) Devonshire Road 1-5 (odd), 6 Waldram Crescent 107-117 (odd) 88-90 (even) Dartmouth Road 1-2 Doctw UII Crescent

- 1,2 Derby Hill Crescent 46-92 (even) 41-69 (odd) Thorpewood Avenue 1-25 (inclusive) Ciyde Vale 1-8 (inclusive) Dartmouth Place

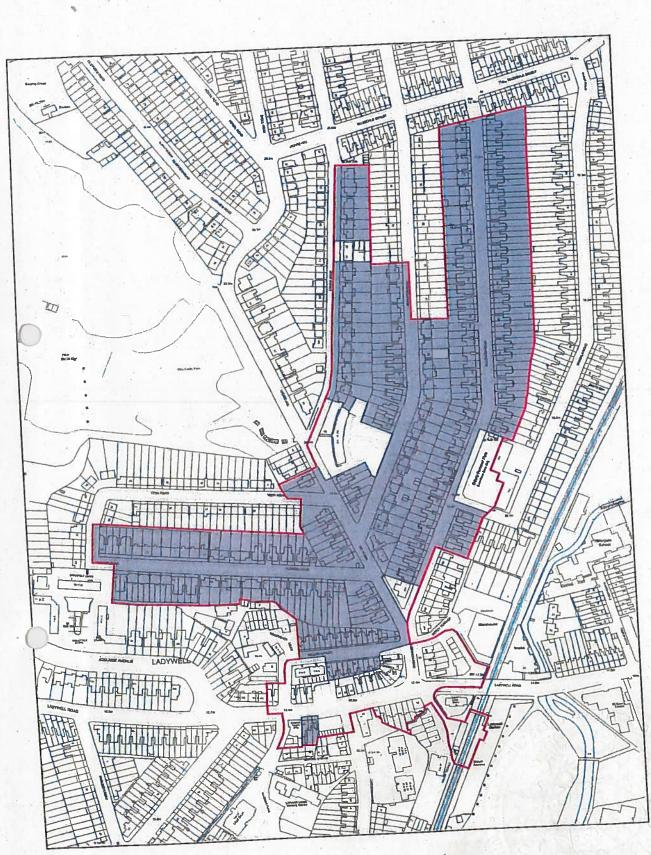
- 5,11-21, 35-43,57,61,65,81,83,101 (odd), 60-86 (even) London Road 1-9 (odd) Taymount Rise

Dated this 24th November 2010

Kath Nicholson Head of Law Duly Authorised officer of the



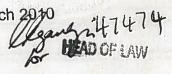




Ladywell Conservation Area



Conservation Area Boundary as designated 24th March 2010



Area covered by Article 4 (1) Direction